





# VEGETATION TYPES AND DIVERSITY IN MENENGAI CALDERA GEOTHERMAL PROJECT AREA, KENYA

Gabriel Wetang'ula<sup>1</sup>, Jackson Akama Raini<sup>2</sup> and Isaac Munyeki<sup>2</sup>

<sup>1</sup>Geothermal Development Company Ltd.
P.O Box17700-20100, Nakuru
KENYA

<sup>2</sup>Friends of Menengai Crater
P.O Box 13493-20100, Nakuru
KENYA

<sup>1</sup>gwetangula@gdc.co.ke, <sup>2</sup>info@friendsofmenengai.org

#### **ABSTRACT**

The study was aimed at documenting the vegetation types in the Menengai Caldera. Line transects were established in each forest type and used as baseline upon which sampling plots were located. Plots of 20x20 m were placed at intervals of 50 m and marked along the transect and used to quantify species distribution patterns and vegetation dominance. Each block was divided into 4 (10x10 m) small plots within which vegetation parameters were determined. In each 10x10 m plot, all flowering plant species were enumerated. In addition, data on density, height and basal area of trees over 5 cm in diameter at breast height was estimated. The degree of forest or woodland cover was recorded on a five-point scale for three life forms i.e. trees, shrubs and herbs. The Daubenmire Cover Scale: 1:0-20%, 2:21-40%, 3:41-60%, 4:61-80% and 5:81-100% was used for determination of species population densities and frequencies. Species uniqueness (endemism, rarity, threat i.e. vulnerable, endangered) was analysed through literature review, voucher specimens and databases at the EA Herbarium. Plant species diversity for the first five plant community types was analysed using Shannon's Diversity Index (H'= $\Sigma$ Pi Ln Pi). Species Evenness analysed using Shannon's Evenness Index (E=H' / H Max).

Overall, 186 different species of plants were recorded in Menengai Caldera with a vegetation cover density range of between 15% and 65%. The caldera floor is classified into 8 plant communities. There were no endemic, rare or new plant species recorded in this study, though certain tree species like *Rubus steudueri* and *Rubus apetalus* are recognized Montane forest species which were recorded in Madrugada farm. This suggests that conservation of these areas is vital. In this regard, efforts are required to conserve the forest and mitigate potential impacts from the ongoing geothermal exploration project in Menengai caldera.

## 1. INTRODUCTION

Forest ecosystems provide a continuous flow of goods and services that support the Kenyan economy directly or indirectly by sustaining livelihoods. Although forests cover only a small area of about 1.7% of Kenya's total land area (Toroitich, 2009), closed forests are crucial water catchments, and harbour a disproportionate amount of Kenya's biodiversity. Among these forests are the five largest blocks (also

2

referred to as "Kenya's water towers"), namely Mt. Kenya, Aberdares, Mt. Elgon, Cherangani and Mau Forest Complex, that has a combined area of 403,000 hectares. Menengai forest located in East Mau forms the northern boundary of Lake Nakuru and has resources that serve lots of benefits to the local communities in form of grazing, materials for construction, food fuel wood, and traditional medicine. However, there is no documentation of these. Further, although different forest resources are extracted from the forest continuously by local communities, the forest managers do not have information on how these resources influence socio-economic and the general wellbeing of those who depend on the forest.

The declining Menengai forest remains to be properly studied for flora and fauna and in particular, the key avifauna and invertebrate taxa, which support the ecosystem services such as pollination. Pollinators have a direct correlation to forest plant numbers, diversity (plant community composition) and population genetics (Calvo and Hortvitz, 1990) and they exert indirect effects on all higher trophic levels organisms that use plants for food or shelter (Abrams, 1995). Key habitat changes affect sensitive species, which may decline or disappear while still undocumented. The African pollinators Initiative, plan of action (Gemmill et al., 2003) highlights what needs to be done to conserve pollinators especially in agro-ecosystems and other habitats (Shepherd et al., 2003).

To guide current and future restoration interventions of the forest, it is important to know the types of flora and fauna and state of the resource users and the level of dependence on the relevant resources.

#### 2. MATERIALS AND METHODS

## 2.1 Study site and Data Acquisition

Menengai (meaning "Mountain of God" in Maasai) lies north of Lake Nakuru and forms the northern divide of the lakes' catchment basin. It rises to a height of 2,278 masl and is the remnant of a volcano that erupted about 200,000 years ago (Leat, 1984). It is considered a dormant volcano, which is a volcano that has erupted in documented history. The last eruption occurred around 1,400 years ago (Leat, 1984).

Following the eruption, the sides of the volcanic crater collapsed inwards forming a large, gaping hole in the crust, called a caldera. Menengai caldera with an area of 90km² and a diameter of 12km is the second largest caldera in Africa after Ngorongoro in Tanzania. Menengai caldera is located in larger Nakuru District at 35° 28′, 35°36′E, and 0°13′, 1°10′S, and is one of the eighteen larger districts of the Rift Valley Province. The larger Nakuru district has recently been subdivided administratively, placing a large section of Menengai caldera in the Rongai and Nakuru north districts.

Rainfall recorded for the last 35 years (1976 – 2010) at Menengai caldera, Madrugada Farm -LR 6886/6, co-ordinate 36.0226°E, 0.2535°S, which is outside (600 m) from Menengai edge indicate that the annual rainfall ranges from 500-1500mm per annum with an annual mean rainfall of 923 mm and is not significantly different from the district annual mean of 988mm (Figure 1). The long-rain season is mainly in April to June while the short-rains season is in October/November. The rainfall shows a declining trend that may be attributed to the destruction of the forest cover. December to March is usually the dry season and the strong winds in the caldera precipitate frequent fire outbreaks. Temperatures range from 25°C-30°C.

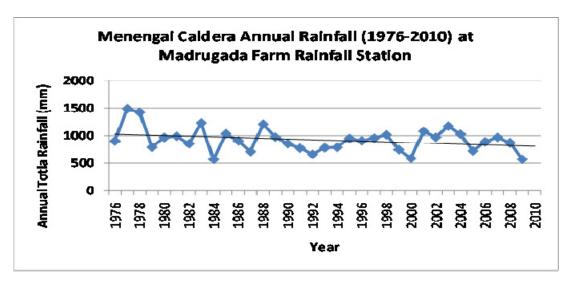


FIGURE 1: 1976 – 2010 Rainfall Madrugada farm, near Menengai caldera's edge (FOMEC, 2010)

Plant surveys were aimed at documenting the diversity of flowering plants in the Menengai Caldera forest system. Plant sampling sites were located at the Wanyororo B borehole drill sites, Central fumaroles, Southwest of the caldera (Madrugada farm), and at two geothermal well pads as shown in Figure 2 (see black circles).

Line transects were established in each forest type and used as baseline upon which sampling plots were located. Plots of 20x20 m were placed at intervals of 50 m and marked along the transect and used to quantify species distribution patterns and vegetation dominance (Mutangah, et al., 1997; KIFCON, 1993). Each block was divided into 4 (10x10 m) small plots within which vegetation parameters determined. In each 10x10 m plot all flowering plant species were enumerated. In addition, data on density, height and basal area of trees over 5 cm in diameter at breast height (DBH) was estimated. The degree of forest or woodland cover was recorded on a five-point scale for three life forms i.e. trees, shrubs and herbs.

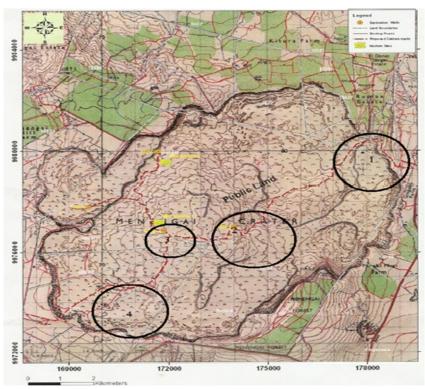


FIGURE 2: Study Area showing the plant sampling sites (modified from. KenGen. 2008)

Daubenmire Cover Scale: 1:0-20%, 2:21-40%, 3:41-60%, 4:61-80% and 5:81-100% was used (KIFCON, 1993). The method is suitable for quantitative vegetation analysis because it allows determination of species population densities and frequencies.

General botanical surveys was also undertaken along each transect, within a band of 10 m on either side. These enabled a better understanding of the various habitat physiognomic structures. Mass plant collection and identification was undertaken with further verification done at East African herbarium. Plants that could not be identified *in situ* were identified at the East African Herbarium in Nairobi.

Floristic diversity was analysed using data on species richness (i.e. total number of species recorded per site) and comparison of floristic similarity between study sites. Forest structure was determined by analysing the canopy cover of different vegetation layers (herbs, climbers, shrubs and trees), diameter at breast height (dbh) and height data.

Species uniqueness (endemism, rarity, threat i.e. vulnerable, endangered) was analysed through literature review, voucher specimens and databases at the EA Herbarium. Species diversity for the different vegetation communities was computed using the modified inverse of Simpson-Yule diversity of concentration, C, for equally abundant species (Dunstan & Fox, 1996). Plant species diversity for the first five plant community types was analysed using Shannon's Diversity Index (H'=Σ Pi Ln Pi). Species Evenness analysed using Shannon's Evenness Index (E=H' / H Max).

## 2.2 Vegetation mapping methodology

Data was collected from various sources namely:

- a) Kenya vegetation map (Map area: Nakuru District; Units: Metric Projection: UTM (Universal Transverse Mercator) Datum: WGS 1984.
- b) Topographical map of Kenya at a scale of 1:50,000 covering Nakuru area (Topo Index 119-1)
- c) Google Earth imagery

The initial map was developed by clipping the shapefile for the area covered by Nakuru in the vegetation map of Kenya in order to remain with the area under study. This was done in Arc GIS 9.30 software by extracting and Clipping using the Analysis Tool. The Clipped output shape file for Nakuru was later overlaid on top of the toposheet in order to add more details in the map.

Google Earth imagery was also used in the analysis. The study area was captured from Google Earth as a jpg-image and later on transferred into a GIS platform for further analysis. The image was georeferenced and additional details for the vegetation shape files obtained through digitizing.

The layers from the analysis process; administration shape file and vegetation shape file, were combined in ArcMap to come up with the final map showing the vegetation distribution in the study area.

### 3. RESULTS AND DISCUSSION

The vegetation map of the study area was prepared. It shows that whole area is covered by vegetation and the cover density ranges between 15% and 65% (Table 1).

The vegetation was differentiated into 8 vegetation types namely: Bushlands (23%), Grasslands (21%), Forests (18%), Disturbed land (14%), Woodlands (10%), Rocky outcrops and lava vegetation (9%), Montane forest (3%) and riverine vegetation (2%). The vegetation cover density map of the area is shown in Figure 3.

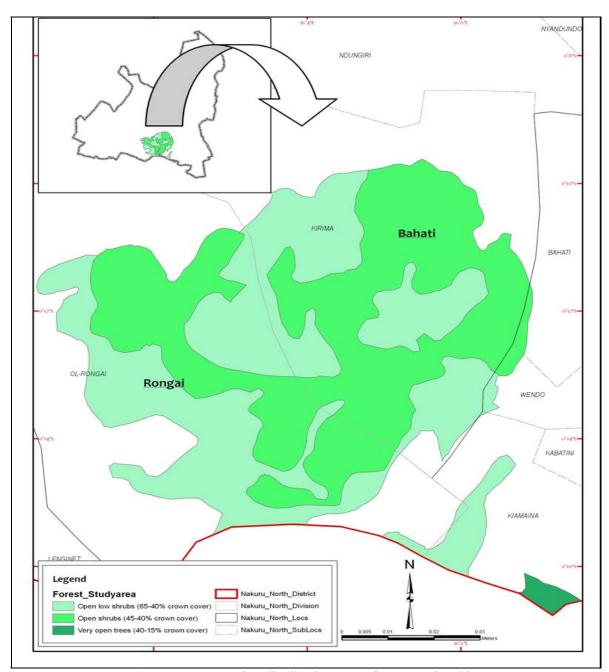


FIGURE 3: Vegetation distribution map of Menengai Caldera

TABLE 1: Plant species diversity and distribution

	Plant communities types				
	1	II	Ш	IV	V
Species diversity	2.48	3.41	1.57	3.24	2.69
Species evenness	0.65	0.78	0.59	0.89	0.69
Species richness	0.46	0.76	0.14	0.42	0.49

The natural vegetation in the caldera and its density, composition, and differentiation are directly related to the climate and economy of the area. The study of plant species and communities as a natural resource is of great importance. A record of 169 species of flowering plants and 17 species of grasses have been recorded in the caldera during this study (Table 2a and 2b).

6

TABLE 2a: Checklist of plant species recorded at the Madrugada Farm section (SW of caldera) during the entire study (June 2009-July 2010) and their biogeographical affinities

Family	Genus	Species	Biogeographic affinities
Malvaceae	Abutilon	hirtum	Riverine
Mimosaceae	Acacia	abyssinica	Acacia woodland
Mimosaceae	Acacia	hockii	Wooded grassland
Ericaceae	Agauria	salicifolia	
	Argyrolobium	fischeri	Wooded grassland
Compositae	Berkheya	spekeana	Grassland
-	Chamaecrista	falcinella	Wooded grassland
	Chenopodium	opulifolium	Wooded grassland
Compositae	Conyza	bonarrensis	Weed in Arable Cultivation
	Conyza	schimperi	Wooded grassland
	Conyza	stricta	Wooded grassland
	Crotalaria	lachnocarpoides	Wooded grassland
Euphorbiaceae	Croton	macrostachyus	Forest & wooded grassland
•	Cyathula	cylindrica	Wooded grassland
	Cynoglossum	coeruleum	Wooded grassland
Compositae	Echinops	amplexicaulis	Wooded grassland
	Erica	arborea	Wooded grassland
Euphorbiaceae	Erythrococca	bongensis	Open woodland & grassland
Proteaceae	Faurea	saligna	Wooded grassland
	Ferula	communis	Wooded grassland
	Helichrysum	forskahlii	Wooded grassland
	Helichrysum	odoratissimum	Wooded grassland
Umbeliferae	Heteromorpha	trifoliate	Bushland
	Heteropogon	contortus	Wooded grassland
	Hibiscus	lunariifolius	Wooded grassland
Lobeliasceae	Lobelia	fervens	Grassland
	Lobelia	holstii	Wooded grassland
	Lotus	bequetii	Wooded grassland
	Melinis	repens	Wooded grassland
	Micromeria	imbricate	Wooded grassland
Geraniaceae	Monsonia	angustifolia	Open woodland & grassland
Loganiaceae	Nuxia	congesta	
Rubiaceae	Oldenlandia	monanthos	Mountain grassland
	Polygala	sphenoptera	Wooded grassland
Proteaceae	Protea	gaguedi	Grassland
Rosaceae	Rubus	steudneri	Mountain forest & upland bushland
Rosaceae	Rubus	apetalus	Mountain forest & upland bushland
	Senecio	mesogrammoides	Wooded grassland
	Senecio	ruwenzoriensis	Wooded grassland
Solanaceae	Solanum	mauense	Forest margins
Solanaceae	Solanum	mauritianum	Wasteland
	Sopubia	ramosa	Wooded grassland

Family	Genus	Species	Biogeographic affinities
Labiatae	Tetradenia	riparia	Bushland
	Themeda	triandra	Wooded grassland
	Vernonia	galamensis	Wooded grassland
	Wahlenbergia	abyssinica	Wooded grassland
	Wahlenbergia	virgata	Wooded grassland
	Zornia	setosa	Wooded grassland
	Total	48	

TABLE 2b: Checklist of plant species recorded during the entire study and their biogeographical affinities. Plant species observed from June 2009-July 2010 at Wanyororo B pump station, (NE crater), the well pads (MW1, MW2, MW3 and MW4), campsite and along new road for geothermal thermal prospecting

Family	Genus	Species	Biogeographic affinities
Malvaceae	Abutilon	mauritianum	Riverine
Mimosaceae	Acacia	tortilis	Bushland
Mimosaceae	Acacia	xanthophloea	Woodland
Mimosaceae	Acacia	lahai	Woodland
Euphorbiaceae	Acalypha	volkensii	Upland grassland
Amaranthaceae	Achyranthes	aspera	Disturbed land
Compositae	Ageratum	conyzoides	Weed in disturbed ground
	Aloe	lateritia	
	Artemisia	afra	
	Arthropteris	orientalis	
Compositae	Aspilia	mossambicensis	Wild bushed grassland
Compositae	Bidens	pilosa	Variable common wasteland
Amaranthaceae	Celosia	anthelmintica	Dry bushland
	Chenopodium	opulifolium	
	Chlorophytum	subpetiolatum	
Verbenaceae	Clerodendrum	myricoides	Dry forest & bushland
Commelinaceae	Commelina	bengalensis	Bushland
Compositae	Crassocephalum	montuosum	Variable common wasteland
	Crotalaria	brevidens	
	Crotalaria	laburnifolia	
	Cucumis	aculeate	
Convolvulaceae	Cuscuta	kilimanjari	Forest
Araliaceae	Cussonia	arborea	Wooded grassland
Araliaceae	Cussonia	holstii	Bushed grassland
	Cyanotis	foecunda	
	Cycnium	tubulosum	
	Cyphostemma	arundo	
Solonaceae	Datura	stramonium	Disturbed land
Dioscoreaceae	Dioscorea	quartiniana Bushland	
Melastomataceae	Dissotis	senegambiensis Grassland	
Sapindaceae	Dodonaea	viscosa var angustifolia	Bushland in rocky lava sites
Dracaenaceae	Dracena	steudneri	Forest
	Dyschoriste	radicans	
Compositae	Emilia	discifolia	Stony area
	Erica	arborea	
	Eriosema	jurionianum	

Family	Genus	Species	Biogeographic affinities
Papilionaceae	Erythrina	abyssinica	Wooded grassland
Euphorbiaceae	Euphorbia	candelabrum	Rocky outcrops in bushland
Moraceae	Ficus	glumosa	Rocky outcrops & hillsides
Moraceae	Ficus	ligens	Rocky sites on lava
Moraceae	Ficus	thonningii	Forest & woodland
	Fuerstia	africana	
Compositae	Galinsoga	parviflora	Weed in moist highlands
-	Geranium	ocellatus	
Urticareae	Girardinia	diversifolia	Wet disturbed land
	Gladiolus	ukambensis	
Papilionaceae	Glycine	wightii	Bushed grassland
	Gnidia	involucrate	
Tiliaceae	Grewia	fallax	Bushed grassland
Tiliaceae	Grewici	similis	Bushed grassland
	Guizotia	scabra	
	Gutenbergia	cordifolia	
	Helichrysum	glumaceum	
Rhamnaceae	Helinus	integrifolius	Bushland grassland
Labiatae	Heonotis	nepetifolia	Forest margin & Roadside
Malvaceae	Hibiscus	cannabinus	Dry grassland
Malvaceae	Hibiscus	fuscus	Grassland
	Hibiscus	aethiopicus	
	hildebrandtii	Chamaecrista	
	Hypoxis	obtusa	
	Impatiens	sodenii	
	Indigofera	arrecta	
	Indigofera	spicata	
Acanthaceae	Justicia	calyculata	Grassland weed
Compositae	Kleinia	abyssinica	Bushland
Verbenaceae	Lantana	camara	Weed in roadside &secondary vegetation
Verbenaceae	Lantana	trifolia	Bushed grassland
Verbenaceae	Lippia	javanica	Woodland
Celastraceae	Maytenus	heterophyltus	
Labiatae	Ocimum	gratissimum	Disturbed bushland
	Oldenlandia	scopulorum	
	Oldenlandia	wiedemannii	
Oleaceae	Olea	europaea	Dry forest & Woodland
Orobanchaceae	Orobanche	minor	Grassland & Forest edges
Oxalaceae	Oxalis	corniculata Upland grassland	
Anacardiaceae	Ozoroa	insignis Wooded grassland	
Graminae	Panicum	maximum	Grassland
	Рарреа	capensis	(Small tree)
	Pavonia	burchellii (P.patens)	
Rubiaceae	Pentas	longiflora	Dry wooded grassland
Rubiaceae	Pentas	lanceolata	Forest edges
	Polygala	erioptera	
	Polygala	petitiana	
	Polygala	sphenoptera	

Family	Genus	Species	Biogeographic affinities
	Protea	gaguedi	
Compositae	Psiadia	punctulata	Bushed grassland
	Pteridium	aquilinum	
Vitaceae	Rhoicissus	tridentate	Wooded grassland
Anacardiaceae	Rhus	natalensis	Bushland
Anacardiaceae	Rhus	vulgaris	Wooded grassland
	Rhynchosia	ferruginea	
	Rhynchosia	minima	
Euphorbiaceae	Ricinus	communis	Dry woodland edges
Rubiaceae	Rubia	cordifolia	Bushed grassland
Poligonaceae	Rumex	usambarensis	Rocky bushed grassland
	Satyrium	macrophyllum	
	Scadoxus	multiflorus	
Oleaceae	Schrebera	alata	Forest & grassland
	Senecio	ruwenzoriensis	
	Senna	didymobotrya	
Caesalpiniaceae	Senra	didymobotyra	Forest edges
Malvaceae	Sida	ovate	Dry grassland
Solanaceae	Solanum	incanum	Variable common wasteland
	Solanum	terminale	
Umbeliferae	Steganotaenia	araliacea	Dry stony hillsides
Scrophulariaceae	Striga	asiatica	Grassland
	Striga	linearifolia	
Compositae	Tagetes	minata	Weed in upland arable land
Compositae	Tarchonanthus	camphorates	Bushed grassland
	Themeda	triandra	
Labiatae	Tinnea	aethiopica	Bushland & Wooded grassland
Tiliaceae	Triumfetta	rhomboidea	Pathsides and disturbed place
Urticareae	Urtica	massaica	Forest edges
Rubiaceae	Vangueria	madaascariensis	Rocky bushland
Compositae	Vernonia	brachycalyx	Dry forest edges
Compositae	Vernonia	lasiopus	Grassland
	Vernonia	gallamensis	
Solanaceae	Withania	somnifera	Woodland
Cucurbitaceae	Zehnesia	scabra	Sand forest, Bushland
	Zornia	setosa	
Total	121		

Results show that the caldera floor is classified into eight plant communities. Plants species with the highest cover/abundance scale was used to name the community type. Bushed grasslands dominated the vegetation and comprised of Tarconanthus camphorates (leleshwa), Euphorbia canderabra, Acacia repanolobium Rhus natalensis, Grewici similes, Acacia tortilis, Cussonia arborea, Kleinia abyssinica, and mixed bushland comprising of Commelina bengalensis, Aspilia mossambicensis, Tinnea aethiopica, Justicia calyculata, Rhoicissus tridentate, Oxalis corniculata, Rhus vulgaris, Ozoroa insignis, Erythrinaabyssinica Celosia anthelmintica, Pentas longiflora, Dioscorea quartiniana, Heteromorpha trifoliate, Tetradenia riparia, Faurea saligna, **Echinops** amplexicaulis.

Open grasslands are composed of various associations of Chloris gayana, Digitaria abyssinica, Sporobolus sp, Hyparhenia, Fibristylis exilis (geothermal grass), Cynodon nlemfuensis, Cynodon dactylon, and Boma Rhode grasses. Plants recorded in open grasslands include Lantana trifolia, Tarchonanthus camphorates, Panicum maximum, Grewia fallax, Striga asiatica, Sida ovata, Rubia cordifolia, Helinus integrifolius, Cussonia holstii, Psiadia punctulata, Vernonia lasiopus, Acalypha volkensii, Dissotis senegambiensis, Hibiscus cannabinus, Hibiscus fuscus, Glycine wightii, Protea gaguedi, Lobelia fervens and Berkheya spekeana.

The forest species include *Urtica massaica*, *Zehnesia scabra*, *Dracena steudneri*, *Senra didymobotyra*, *Ficus thonningii*, *Orobanche minor*, *Olea europaea*, *Pentas lanceolata*, *Cuscuta kilimanjari*, *Croton macrostachyus*, *Erythrococca bongensis*, *Solanum mauense*, *Monsonia angustifolia*, *Nuxia congesta*, *Agauria salicifolia*, *Acacia abyssinica* and *Acacia hockii*.

Orchidaceae, commonly referred to as the Orchid family, is a morphologically diverse and widespread family of monocots. The taxonomy of this family is in constant flux, as new studies continue to identify more classificatory elements. The Orchidaceae is currently placed in the order Asparagales by the APG III system of 2009. A majority of orchids are perennial epiphytes, which grow anchored to trees or shrubs. Other species are lithophytes, growing on rocks or very rocky soil. One orchid genus, Vanilla, is commercially important, used as a flavouring. The scent of orchids is frequently analysed by perfumists (using Gas-liquid chromatography) to identify potential fragrance chemicals. The other important use of orchids is their cultivation for the enjoyment of the flowers.

Results of the vegetation study in the show presence of 14 orchids. These include *Polystachya transvalansis* (yellow flowers), *Ansallia Africana* (spotted orchid), *Ranyaeris amaniansis* (tree orchid), *Brachyconyttis pubancans*.

Two ground orchids namely, Satyrium cheirophorum Rolfe (pink flowers and leaves) and Pteroglossapis ruwenzoriensis (Rendle) Rolfe (white flowers with violet centre "lip") have been described as rather unusual. Other orchid species include; Foxglora spp., Cremastill spp., Gladioli spp., Eurochila spp., Tessolatta spp., Straga spp., Gollingansis simplex, and chamnangis spp. (tree orchid).

# 4. CONCLUSION AND RECOMMENDATION

For any geothermal project, land is required for drill pads, access roads, steam lines, power plant and transmission lines. During such development, soil in these areas may compacted and changed hence impacts on vegetation may include loss of indigenous species and species diversity; increased risk of invasive species; increased risk of topsoil erosion and seed bank depletion; increased risk of fire; and alteration of water and seed dispersal. This study which is a baseline recommends for regular vegetation mapping and monitoring during implementation of Menengai Geothermal drilling project.

#### **ACKNOWLEDGEMENTS**

We would like to thank the Geothermal Development Company Limited (GDC) for funding the study as part of the Menengai Geothermal Exploration Project. The authors are grateful to Mr. Peter Barclay of Madrugada Farm Limited for providing secondary data and assistance during fieldwork and The National Museums of Kenya for their technical support. The views opinions expressed herein are those of the author(s), and do not necessarily reflect the views of the GDC.

#### REFERENCES

Bridson, D. and Forman, L., 1998: *The herbarium handbook* (3<sup>rd</sup> ed.) Royal Botanic Gardens, Kew, London.

Emerton, L., 1996: *Participatory environmental valuation: Subsistence forest use around the Aberdares, Kenya.* African Wildlife Foundation, Nairobi, Kenya.

Huxley, C.H, Lock, J.M. and Cutler, D.F., 1998: *Chology, taxonomy & ecology of the floras of Africa & Madagascar*. Royal Botanic gardens, Kew, London.

Kokwaro, J.O., 1994: Flowering plant families of East Africa. East Africa Educational Publishers, Nairobi.

Lawrence, G.H.M., 1951: Taxonomy of vascular plants. The MacMillan Company, New York.

Lind, E.M., and Morrison, M.E.S. 1974: Eat Africa vegetation. Longman, London.

Leat P.T, 1984: Geological evolution of the trachytic caldera volcano Menengai, Kenya, Rift Valley. *J. Geol. Science*, 141, 1057-1069.

Mutangah, J.G, Musila, W.M., Mwangangi, O.M. and Muiruri V., 1997: *The vegetation of Makongo remnant forest in Makueni district*. Plant Conservation Programme, National Museums of Kenya.

Phillips, D. and Gentry, A.H., 1993: The useful plants of Tambopata, Peru. I. Statistical Hypotheses Tests with a New Quantitative Technique. *Economic Botany*, 47-1, 15-32.

Toroitich, Z., 2009: *Challenges in the restoration of Mau forest complex: First hand experiences*. Proceedings of the SUMAWA Mau Forest Complex Conference, April 2009, 217-222.

Wetangula et al., 2008: Menengai geothermal drilling project. KenGen, Nakuru EIA final report.