W

06

THE UNITED NATIONS UNIVERSITY



ORKUSTOFNUN NATIONAL ENERGY AUTHORITY

LECTURES ON GEOTHERMAL ENERGY IN THE PHILIPPINES

Bernardo S. Tolentino

Geothermal Training Programme Reykjavík, Iceland Report 12, 1986

378 00 Um

(N) THE UNITED NATIONS UNIVERSITY

ORKUSTOFNUN NATIONAL ENERGY AUTHORITY

LECTURES ON GEOTHERMAL ENERGY IN THE PHILIPPINES

Bernardo S. Tolentino

Geothermal Training Programme Reykjavík, Iceland Report 12, 1986

BÓKASAFN

PREFACE

Since the foundation of the UNU Geothermal Training Programme in 1979, it has been customary to invite annually one geothermal expert to come to Iceland as a UNU Visiting Lecturer. The UNU Visiting Lecturers have been in residence in Reykjavik from about two weeks to about two months. They have given a series of lectures on their speciality and held discussion sessions with the UNU Fellows attending the Training Programme. The lectures of the UNU Visiting Lecturers have also been open to the geothermal community in Iceland, and have always been very well attended. It is the good fortune of the UNU Geothermal Training Programme that so many distinguished geothermal experts with an international reputation have found time to visit us. Their contribution to the Training Programme has been very significant. Following is a list of the UNU Visiting Lecturers from 1979-1985:

| 1979 | Donald E. White | USA |
|------|-----------------------|-------------|
| 1980 | Cristopher Armstead | UK |
| 1981 | Derek H. Freeston | New Zealand |
| 1982 | Stanley H. Ward | USA |
| 1983 | Patrick Browne | New Zealand |
| 1984 | Enrico Barbier | Italy |
| 1985 | Bernardo S. Tolentino | Philippines |

It is a special pleasure to welcome the UNU Visiting Lecturer of 1985, Mr. Bernardo S. Tolentino, Geoscientific Manager of the Energy Development Corporation of the Philippine National Oil Company. He has been one of the key persons in leading the remarkable development of geothermal resources in the Philippines over the last decade. He participated in the international UNU Geothermal Workshop in 1978, where it was decided to encourage the UNU and the Government of Iceland to establish the UNU Geothermal Training Programme, and he nominated from his staff the first two scientists who received UNU Fellowships for geothermal training in Iceland. We hope that his visit will further strengthen the very strong ties between the geothermal communities in the Philippines and Iceland. In this report are presented some of the lectures that Bernie Tolentino gave Reykjavik in September 1985.

> Ingvar Birgir Fridleifsson, Director, United Nations University, Geothermal Training Programme.

Geothermal Development in the Philippines Update and Program

Bernardo S. Tolentino and Balbino C. Buñing Geothermal Division PNOC-Energy Development Corporation

INTRODUCTION

The Philippines, like most developing countries, was shocked by the 1973 oil crisis. As it was almost 95% dependent on imported oil for its energy requirement, the supply uncertainties threatened to abort on-going programs on economic and social development of the country. Its oil bill went up to astronomical proportions from US\$230 million in 1974 to US\$2.6 billion in 1982.

The Government's initial steps to expand its participation in the oil industry — from refining to marketing, and even international and inter-island oil movement — provided some cushion to dampen the impact of the crisis. It became increasingly clear that the country could not forever depend on imported oil and thus, alternative energy sources must be tapped to ultimately achieve self-reliance. Under this scenario, the Government embarked on an energy development strategy which will reduce the country's dependence on foreign petroleum.

This strategy mandates, among other things, the implementation and maintenance of a comprehensive, aggresive and accelerated energy resource development program. Thus, diversification from depletable to renewable sources of energy became the main objective of the program with emphasis on indigenously-abundant and regenerative forms. And slowly but steadily, geothermal energy has risen to become the most viable and reliable alternate source of energy, substantially cutting down the country's dependence on oil.

THE CONTRIBUTION OF GEOTHERMAL ENERGY

In 1983, geothermal energy accounted for 7.03 million barrelsof-oil-equivalent (MMBOE) of the total energy used in the Philippines, or an equivalent of 7.14% contribution to the mix. The following year, 1984, saw its contribution rose to 8.33% or 7.80 MMBOE worth about US\$27 million. That ranks geothermal energy second to hydro resources at 10% of the supply mix. It was a major leap for the share of the geothermal sector from a low 2.73 MMBOE in 1979 with 223 MWe of generating capacity to 894 MWe in 1984. At this time also, the country's dependence on foreign oil has been reduced to 58% from 64.5% of 1983 (Fig. 1). This is already closed to the 50% self-reliance targetted at the end of 1985, which is also the end of the 10-year energy program which started in 1973 designed to overcome the adverse effects of the energy crisis.

THE PAST - A RESUME

The Philippines has a "geothermal advantage" by being located within the so-called Circum-Pacific Belt of Fire where vast geothermal resources associated with decadent volcanism have been proven to exist. Early workers from the Commission on Volcanology (now Philippine Institute of Volcanology and Seismology or PIVS) obviously recognized this advantage when they started local studies on geothermal energy in 1962. In cooperation with the National Science Development Board (now National Science and Technology Authority or NSTA), they conducted geothermal exploration initially in the Tiwi area in Albay (Fig. 2) and later in some other localities with known surface thermal manifestations such as Tongonan in Leyte, Palinpinon in Negros Oriental and Makiling-Banahaw in Luzon near Manila. The Tiwi research project gained more momentum when some electric bulbs were lighted by geothermal power for the first time in the Philippines on April 2, 1967. And before the end of that year, the Philippine legislature passed a law facilitating access to geothermal prospect areas and setting aside such areas as national geothermal reservations. Thus, long before the onset of energy crisis in 1973, the Philippines had already laid down the groundwork for the exploration of the country's geothermal resources.

Continued but small scale exploration at Tiwi by the then Commission on Volcanology resulted in the successful installation of a 2.5 kw non-condensing pilot plant utilizing geothermal energy. This plant paved the way for the Government's decision to start the commercial development of the Tiwi field. The National Power Corporation (NPC) was given the task of exploring and developing the field through a service contract with Philippine Geothermal, Inc. (PGI), a fully-owned subsidiary of Union Oil of California (UNOCAL).

While Tiwi was being developed, NPC, and later the Philippine National Oil Company's Energy Development Corporation (PNOC-EDC), continued to explore more prospects, notably Tongonan and Palinpinon in the Visayas and Makiling-Banahaw (Mak-Ban) in Luzon (Fig. 2). The national effort paid off with the installation of a 3-MW semicommercial geothermal power plant in Tongonan in July, 1977 and the subsequent commercial utilization of geothermal energy in the country in 1979 with the harnessing of 220 MWe for the Luzon grid from two 55-MWe units each in the Tiwi and Mak-Ban fields. The ensuing years saw the continuous build-up of geothermal generating capacity proceeding with the upgrading of the Tiwi and Mak-Ban fields in 1980, 1982 and 1984 and the commissioning by PNOC-EDC of a 112.5 MWe plant each in Tongonan and Palinpinon in 1983 (Table 1). By the end of 1984, a total of 894 MWe was already on stream, supplying 660 MWe to the Luzon grid and the rest to the Visayas (Table 2).

FIELD DEVELOPMENTS

Assessments of the geothermal potential of developed fields such as Tongonan, Palinpinon, Tiwi, Mak-Ban and lately Bacon-Manito indicate that reserves are in excess of present and planned generating capacities (Fig. 3). Tiwi at present has a proven capacity of 545 MWe at the wellheads of 87 productive wells.

Mak-Ban: The second area developed by PGI, Mak-Ban in Laguna has 415 MWe of proven capacity and presently generates 330 MWe for the Luzon power grid. Todate, 69 wells have been reported completed of which 14 are reinjection wells. The third 110-MWe power plant in this field was commissioned in 1984.

Tongonan: So far, the Tongonan field in the Visayas appears to have the largest reserves in the country. The sector of the field that has been adequately tested has an assessed potential of 450 MWe for an estimated plant life of 25 years. The total field reserves is placed at 885 MWe. A total of 52 deep wells have been completed since the start of exploration drilling and field development in 1976; 38 are tested production wells, 9 are reinjection wells and the rest are either unproductive or to be tested yet. While 360 MWe have been confirmed at the wellheads of the 38 production wells, only 12 of thom were sufficient to fully support the first 112.5 MWe power plant in the field. Another 37.5 MWe generating unit is planned for installation in 1989 when the projected industrial consumption of electricity in Leyte and the neighboring island province of Samar will have increased.

Palinpinon: A second field in the Visayas, Palinpinon on the island province of Negros, is also in an advanced stage of development. Palinpinon I, the first 112.5 MWe power plant in

- 4 -

the field, was put in operation in 1983 and plans are underway for the development and installation of a second 112.5 MWe power facility in the 1990's. A total of 53 deep wells have already been drilled todate, including the 2 exploration wells in Dauin, an extension of the project. Thirty-two of these wells are productive, 12 are for reinjection purposes and the rest are either non-productive or have yet to undergo testing. A total of 180 MWe have been confirmed from the tested production wells, 21 of which are hooked up to Palinpinon I. Assessments done on the field have put its reserves at about 700 MWe for a 25-year plant life.

Bacon-Manito: The fifth geothermal field in an advanced stage of development is Bacon-Manito (Bac-Man) in the provinces of Albay and Sorsogon, southern Luzon. Fifteen deep wells have been completed by the middle of 1985 in the development area called Palayang Bayan. Eleven of these wells have a tested output of 76.3 MWe, all of them for hook-up to the first power facility. The rest are part of the programmed wells intended for reinjection purposes. Recent assessments on the resource within the drilled area of 12 sq. km. indicate that reserves of about 150 MWe for a 25-year plant life have already been delineated. Plans for a 110 MWe power facility are thus on the way for a projected full commissioning in early 1990. Three more exploratory wells have been drilled for direct utilization in the lowland area of Manito, an extension of the Bac-Man Project, north of the present site for 110 MW development.

EXPLORATION ACTIVITIES BY PNOC-EDC

Today, there are at least 27 identified geothermal prospects in the country, dotted by more than a hundred surface thermal

- 5 -

manifestations that occur as hot and warm springs, cold springs, geysers, solfataras, fumaroles, altered grounds, boiling mud pools and others. Most of these prospects have been identified with about 25 volcanic centers over the entire length of the archipelago.

Luzon Island

Mt. Pinatubo: PNOC-EDC completed a year-long comprehensive geoscientific investigation of the Mt. Pinatubo prospect in Zambales in early 1984. Evaluation of the data indicate a resource with possible subsurface temperature of 300 deg. C situated within a geological environment typical of most Philippine geothermal fields, i.e., within the peripheries of coalescing Tertiary to Quaternary andesitic volcanoes. Extensive thermal manifestations, such as steaming vents, altered grounds and warm springs characterized the area's physical features. Its strategic location with respect to power consumer centers in Central Luzon and its proximity to the power-hungry Metro Manila area makes it a good candidate for development in the near future.

Irosin-Bulusan: This prospect in the province of Sorsogon, southern Luzon also promises to be a viable geothermal power project in the near future. The area is situated about 35 km south of the Bacon-Manito field at the western limb of the active Bulusan volcano. PNOC-EDC started geoscientific investigation in the area in 1984.

Visayas Region, Central Philippines

Biliran and Burauen: In the Visayas Region, the Biliran and Burauen prospects in the province of Leyte top the list of priority areas for future development. Both prospects lie along the trace of the master fault of the country known as the Philippine Fault. Three deep exploration wells had been drilled in Biliran. All of them were able to sustain discharge for a total tested output of 8 MWe. A maximum temperature of 332 deg. C was measured in one of the wells suggesting its proximity to the probable center of the resource. Additionally, vertical electrical soundings (VES) taken at 19 stations in early 1984 provided information supportive of the indications from the well data.

Detailed geochemical, geological and geophysical investigations in the Burauen prospect were completed in 1983. Evaluation of the data indicated an extensive and high temperature resource at a range greater than 300 deg. C.

Mindanao-Palawan Region, Southern Philippines

Manat-Amacan: In the Mindanao-Palawan Region, seven geothermal localities have been identified. The Manat-Amacan prospect in Davao del Norte had received the most extensive exploration activities including 3 shallow exploration wells (957 to 1067 m deep) and 1 deep exploration well at 2692 m that was completed and tested in A maximum temperature of 267 deg. C was recorded 1983. in the deep well and indications from well tests data favor the existence of a probable resource nearby. This well, which builds up pressure and discharge without stimulation, however, displays a cyclic behaviour on flowing condition and dies within a few hours after each discharge. The poor permeability in the well is interpreted to be causing the said behaviour.

Mt. Apo-Kidapawan: Another promising geothermal area in Mindanao is the Mt. Apo-Kidapawan prospect located at the slopes of the famous Mt. Apo, the highest peak in the Philippines. Data from a complete suite of geoscientific surveys have been evaluated recently and sites and targets for the initial 3 to 4 wells exploration program have already been identified. Traverse and sounding data from Schlumberger resistivity surveys defined a geophysical target area of 15 to 28 sq. km. at the northwestern side of the mountain. Reservoir temperatures greater than 240 deg. C. have been estimated from the geochemistry of the thermal fluids discharging from numerous warm and hot springs, gas seepages and solfataras.

Initial studies ranging from reconnaissance surface investigations to shallow exploratory drilling have been undertaken at other prospects over the length of the archipelago, such as; Mt. Cagua, Mabini-Lemery, Montelago-Naujan, Marinduque Island, Anahawan, Mambucal, Panay Island, Balingasag, Manlindang, Mt. Matutum and Surigao. Further work in these areas will be conducted in accordance with national priorities on energy development.

EXPLORATION BY OTHER AGENCIES

PNOC-EDC is not alone in the teask of exploring for geothermal resource areas in the Philippines. The Bureau of Energy Development (BED) of the Ministry of Energy (MOE) also does exploration work to upgrade the data on the known resource areas in the hope of attracting participation from the private sector and foreign investors.

Luzon Island

Daklan and Buguias: BED, in cooperation with the Japan International Cooperation Agency (JICA) started the exploration of Daklan and Buguias in 1980. However, Buguias project has been suspended since August, 1981 and only works in Daklan can be completed in 1983 with Electroconsult of Italy and PNOC-EDC joining in drilling and testing 5 deep exploration wells. Evaluation of the field and well data provided evidence for the presence of a geothermal resource beneath the area. However, the limited zones of permeability intersected by the wells had restrained commercial steam production, with only 1 well producing 3 MWe then dying after one year continuous testing.

Acupan-Itogon: JICA's interest on Buguias was shifted to a new area, the Acupan-Itogon prospect in Benguet, in 1981. Thorough surface geological, geophysical and geochemical investigations were conducted by JICA, represented by Bishimetal of Japan, and BED followed by the drilling of 7 shallow thermal gradient holes until early 1984. Prior to the drilling of the first deep exploration well, PNOC-EDC conducted shallow resistivity traverse surveys over an area of 326 sq. km. in an attempt to correlate the resistivity anomalies found in Daklan to those of Acupan. Results revealed an isolated 6 sq. km. resistivity anomaly associated with the thermal manifestations about a volcanic breccia pipe near the center of the prospect. Because of limited pad space, the well was drilled directionally and completed at a depth of 1677 m. in mid-February 1985. The well was spudded-in in late December 1984. Its total length is 2001 m. with a throw of 942.5 m. Maximum temperature was 240 deg. C. recorded at the bottom after 19 days shut

condition. Two attempts were made to discharge the well using a package boiler to stimulate flow. Both attempts failed.

Batong-buhay: In 1982, Caltex (Philippines), Inc. was awarded an exploration permit by BED for the exploration of Batong-buhay in the Kalinga/Apayao provinces in the Central Cordillera of northern Luzon. The award was extended to June 1983 for additional work in the area where a 10 ohm-meter anomaly was defined over an area of approximately 6 sq. km. The exploration also resulted in the identification of more hot springs and fumaroles in previously unexplored terrain and the preliminary siting of deep exploratory wells. It was reported that GeothermEx, Inc., a U.S.-based consulting company, did the above work for CPI.

Mainit-Sadanga: Work in the Mainit-Sadanga prospect involved an assessment of the operating conditions for exploration as well as a survey of the sites for 3 temperature gradient holes and resistivity survey stations.

In southern Luzon, two prime prospects for geothermal energy resource were also investigated by two foreign exploration firms under a one-year non-exclusive geothermal exploration permit granted by BED.

Mt. Labo: Total Exploration (TOTAL) and Philippine Oil and Geothermal Exploration, Inc. (POGEI) conducted geoscientific works over 120,000 hectares of land in the Mt. Labo prospect. Preliminary analyses of photogeological and volcanogeological data and resistivity information indicate the possible existence of a 15-sq. km. resource area with a postulated temperature greater than 260 deg. C.

Isarog-Iriga: The Iriga-Isarog prospect, not too far from the Mt. Labo area, was surveyed by Ultrana Nuclear and Minerals Corporation (with Canada Northwest Energy, Ltd.) in 1983. Reconnaissance geological and geochemical studies were conducted in the area.

DIRECT HEAT UTILIZATION

Geothermal energy development in the Philippines is not confined to electrical power generation. Considerable effort has been spent also on direct industrial application, with the Philippine Institute of Volcanology and Seismology (PIVS), formerly Commission on Volcanology (COMVOL), at the forefront.

In March 1973, a salt-making experimental plant utilizing geothermal steam for evaporating sea water was first put to operation in Tiwi, Albay. Various studies on other non-electrical utilization of geothermal energy produced encouraging results. A fish canning process utilizing geothermal steam has been developed by PIVS in 1983 at its pilot plant in Tiwi. The results proved the absence of microbial growth and the acceptability of the product.

Research on the feasibility of extracting magnesium and potassium chloride from the pilot plant's waste products is also underway.

The establishment of an industrial estate in the Manito lowlands, the northern extension of the Bacon-Manito geothermal project, is also being studied by PNOC-EDC. Results from tests conducted in 3 exploration wells in this area proved that sufficient mass and heat are available for direct heat application of geothermal energy. In the list of possible uses offered to the private sector are grain drying and abaca fiber processing, two of the leading sources of livelihood of the Manito folks, aside from fish-drying.

GEOTHERMAL MANPOWER DEVELOPMENT

Coupled with the Government's aggressive energy development strategies is also an extensive manpower development program. On-the-job training with experts from New Zealand has been successfully implemented. Special studies from short training missions to masterate and doctorate studies for the local geothermal scientists and engineers have been given full support by the Philippine Government and sponsoring countries and international agencies, such as New Zealand, Iceland, Japan, Italy, USA and the United Nations Development Program (UNDP). In-house personnel development programs have also been pursued by the government agencies involved in geothermal exploration and development in the country, all of which are geared towards the development of a highly capable and sufficient indigeneous manpower base.

OUTLOOK

The Philippines, at present, has a total of 5,099 MWe installed capacity, of which 894 MWe (17.5%) is from geothermal source. With this capacity, the 8 commercial geothermal power plants in 4 producing fields in the country produced a combined output of about 4,540 gigawatt-hours (GWh) in 1984, which was 25.5% of the total electrical energy generated that year (Table 3). With the planned commissioning of the first nuclear power plant in the country before the end of 1985 and other power plants in the succeeding years, geothermal's contribution to the total energy demand is expected to decline percentage-wise. Nonetheless, the completion of a 110-MWe geothermal power plant in the Bacon-Manito field, Luzon Island, and an additional 37.5 MWe generating unit in Tongonan field, Leyte, will bring the nationwide installed geothermal power generating capacity to 1,041.5 MWe and a projected utilization of 6,535 GWh by 1990 (Table 3). Sustained exploration of more prospects throughout the country, not only by government-owned agencies, but also by interested foreign investors can eventually make the Philippines the world's leading producer of geothermal power and a major user of geothermal energy for direct industrial applications before the turn of the century.

ACKNOWLEDGEMENT

The authors are indebted to Dr. Raymundo S. Punongbayan of the Philippine Institute of Volcanology and Seismology, Mr. T.N. Minette of Philippine Geothermal, Inc., Dr. Rogelio Datuin of the National Power Corporation and Mr. Alfredo C. Troncales of the Bureau of Energy Development of the Ministry of Energy for the invaluable information they provided in the making of this paper.

REFERENCES

Buning, B.C., R.A. Camales, R.C.M. Malate, M.E.G. Urbino, V.C. Clemente, M.C. Vergara, E.L. Bueza, H.P. Ferrer and J.B. Pornuevo, 1985 - A Resource Assessment for the Proposed 110-MWe Bac-Man I Geothermal Power Plant, PNOC-EDC unpublished report, Philippines, 147 p. GeothermEx, Inc., 1982 — An Evaluation of the Geothermal Reservoir at Palinpinon, Negros Oriental, Philippines, unpublished report, 379 p.

GeothermEx, Inc., 1983 - Geothermal Resource Assessment for Palinpinon II plant, Negros Oriental, Philippines, unpublished, 88 p.

Malixi, P.V. and B.S. Tolentino, 1982 — Philippine Geothermal Potential and National Strategies for Its Development, Offshore Southeast Asia 1982 Conference proceedings

Ministry of Energy, 1983 - Ministry of Energy Report for 1983, Philippines, 40 p.

Ministry of Energy, 1984a - Accomplishment Report: Energy Self-Reliance, 1973-1983, Philippines, 16 p.

Ministry of Energy, 1984b - Energy Sector Report: 1973-1984, Philippines, 28 p.

National Power Corporation, 1984 - Power Expansion Program, June 1984, Philippines, 86 p.

Velasco, G.Z., 1985 - Local Energy Contributes 42% of Total (local press release), Bulletin Today, January 7, 1985, p. 24.

Commission on Volcanology, 1973 - The Geothermal Salt-Making Research Plant (A Joint Research Project of the Naval Shore Establishment, Philippine Navy, Commission on Volcanology, and National Science Development Board, Philippines)

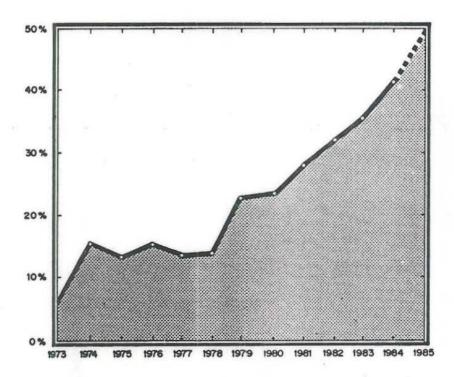


Fig.1 Energy self-reliance 1973-1985(in percentage independence from foreign oil)

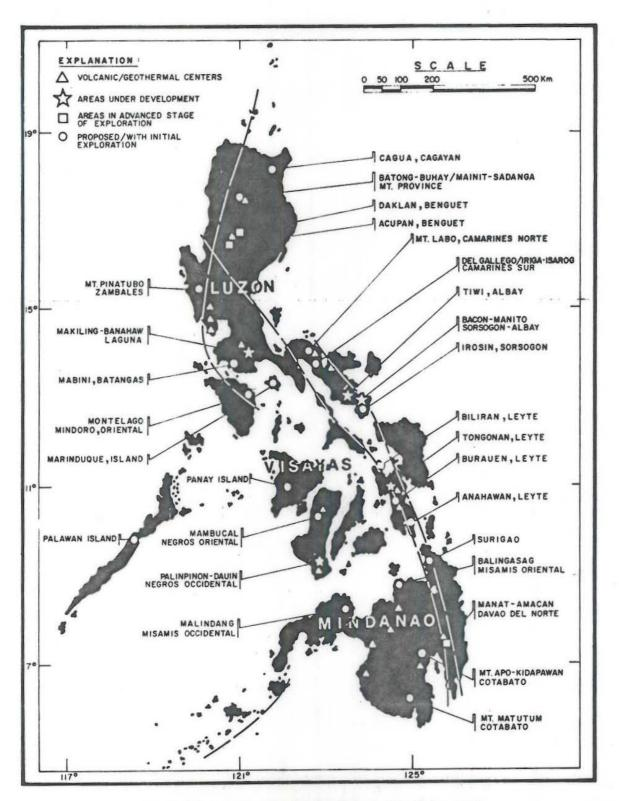


Figure 2. Philippine geothermal areas undergoing exploration and development

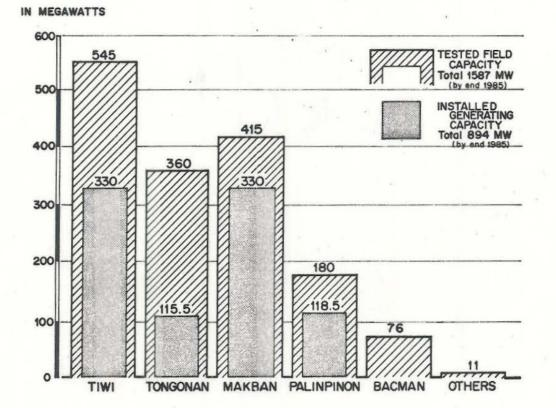


Fig.3 Geothermal development status

| FIELD | 1983 | 1984 | 1985 | 1989 | 1990 | Total 1990 |
|---|-------|--|-------|-------|--------|---|
| Tiwi | 330.0 | | | | | 330.0 |
| Mak-Ban | 220.0 | 110.0 | | | | 330.0 |
| Tongonan | 115.5 | | | 37.5 | | 153.0 |
| Palinpinon | 118.5 | | | | | 118.5 |
| Bacon-Manito | | | | | 110.0 | 110.0 |
| TOTAL | 784.0 | 110.0 | | 37.5 | 110.0 | 1041.5 |
| UMULATIVE TOTAL | 784.0 | 894.0 | 894.0 | 931.5 | 1041.5 | |
| and the second se | | and a second | | | | and the second se |

Table 1. National Geothermal Power Expansion Program* Installed and Planned Capacities (in MWe)

*SOURCE: National Power Corporation Expansion Program, June 1984.

| | | 1983 | 1984 | 1985 | 1989 | 1990 | Total 1990 |
|---------------|-----------|---------|---------------|---------|---------|---------|------------|
| Geothermal | Luzon | 550.0 | 110.0 | | 0.0 | 110.0 | |
| | Visayas | 234.0 | 0.0 | | 37.5 | | |
| | Mindanao | 0.0 | 0.0 | | 0.0 | | |
| | Sub-total | 784.0 | 110.0 | | 37.5 | 110.0 | 1,041.5 |
| Fossil Fuels | Luzon | 2,230.0 | | | 0.0 | 0.0 | |
| | Visayas | 238.3 | | | 0.0 | 0.0 | |
| | Mindanao | 172.9 | | | 100.0 | 100.0 | |
| | Sub-total | 2,641.2 | | | 100.0 | 100.0 | 2,841.2 |
| Hydroelectric | Luzon | 1,126.2 | | | | 23.0 | |
| (m.) | Visayas | 2.0 | | | | 0.0 | |
| | Mindanao | 435.6 | | | | 0.0 | |
| | Sub-total | 1,563.8 | | | | 23.0 | 1,586.8 |
| Nuclear | Luzon | | | 620.0 | | | 620.0 |
| | Sub-total | 27.6 | а 3 артини | | | | 620.0 |
| | TOTAL | 4,989.0 | 110.0 | 620.0 | 137.5 | 233.0 | |
| Cumulat | ive Total | 4,989.0 | 5,099.0 | 5,719.0 | 5,856.5 | 6,089.5 | 6,089.5 |

Table 2. National Power Expansion Program* Installed and Planned Capacities (in MWe)

*SOURCE: National Power Corporation Power Expansion Program, June 1984.

| ENERGY SOURCE | 1983 | 3 | 1984 | 4 | 198 | 5 | 1988 | 3 | 198 | 9 | 1990 | 0 |
|---------------|--------|-------|-------|-------|-------|-------|-------|-------|-------|-------|-------|-------|
| Geothermal | 4,093 | 21.9% | 4,540 | 25.5% | 4,686 | 24.5% | 5,682 | 24.4% | 6,131 | 24.5% | 6,535 | 24.4% |
| Fossil Fuels | 11,623 | 62.2% | 7,727 | 43.5% | 6,000 | 31.4% | 6,247 | 26.8% | 7,142 | 28.5% | 8,266 | 31.0% |
| Hydroelectric | 2,965 | 15.9% | 5,514 | 31.0% | 6,526 | 34.2% | 7,873 | 33.7% | 7,957 | 31.8% | 8,142 | 30.4% |
| Nuclear | 0 | 0 % | 0 | 0 % | 1,900 | 9.9% | 3,531 | 15.1% | 3,803 | 15.2% | 3,803 | 14.2% |
| | | | | | | | | | | | | |

*SOURCE: National Power Corporation Expansion Program, June 1984.

APPENDIX A

| Table 1 | - | Present and Planned Production of Electricity |
|---------|--------------|--|
| Table 2 | - | Present Utilization of Geothermal Energy for Direct Use |
| Table 3 | - | Information About Geothermal Localities |
| Table 4 | - | Wells Drilled for Electrical Utilization of Geothermal Resources to January 1, 1985 |
| Table 5 | . | Wells Drilled for Direct Heat Utilization of Geothermal Resources to January 1, 1985 |
| Table 6 | - | Allocation of Professional Personnel to Geothermal Activities |

| Table 1. Present and Planned Production of Electricity |
|--|
|--|

| | | Geot | Geothermal | | Fossil Fuels | | Hydroelectric | | clear |
|--|---------------------|-----------------|-----------------------|-----------------|-----------------------|-----------------------------|-----------------------|-----------------|-----------------------|
| | - | Capacity MWe | Utilization GWh/yr | Capacity MWe | Utilization GWh/yr | Capacity MW _e | Utilization GWh/yr | Capacity MWe | Utilization GWh/yr |
| In operation Janu | ary 1985 | 894.0 | 4,686.0 | 2,641.2 | 6,000.0 | 1,563.8 | 6,526.0 | 620.0 | 1,900.0 |
| Under construction Janu | ary 1985 | - | - | - | - | - | - | - | - |
| Funds committed, but under construction Janu | not yet ary 1985 | - | - | - | - | - | - | | - |
| Total projected use | by 1990 | 1,041.5 | 6,535.0 | 2,841.2 | 8,266.0 | 1,586.8 | 8,142.0 | 620.0 | 3,803.0 |

Table 2. Present Utilization of Geothermal Energy for Direct Heat

*Type of Use

I = Industrial process heat

D = District Heating

B = Bathing and swimming G = Greenhouses O = Other (specified by footnote)

C = Airconditioning A = Agricultural drying F = Fish and other animal farming ••Enthalpy information is given only if there is steam or two-phase flow.

| Locality (Footnote for Comments) | | | Maximu | m Utilizatio | on | Average Annual Utilization | | | | | | |
|--|-----------|----------------|--------|------------------|-------|----------------------------|----------------|-------|------------------|-------|--------|--|
| | Flow Rate | Temperature °C | | Enthalpy** kJ/kg | | Flow Rate | Temperature °C | | Enthalpy** kJ/kg | | | |
| | | kg/s | Inlet | Outlet | Inlet | Outlet | kg/s | Inlet | Outlet | Inlet | Outlet | |
| Tiwi ¹ | 1,A,F | 2.1 | 126 | 100 | - | - | | | | | | |

"Well CV-T-7 in Tiwi (see Table 3 also) is now used to feed hot water to a multi-purpose geothermal experimental plant.

- 23 -Tolentino and Builing

Table 3. Information About Geothermal Localities

Rock¹ = Main type of reservoir rock. Water² = Total dissolved solids, in mg/kg, before flashing. Put v for vapor dominated. Status³

N = Identified geothermal locality, but no assessment information available. R = Regional assessment P = Pre-feasibility studies

F = Feasibility studies (reservoir evaluation and engineering studies) U = Commercial utilization

| Leveller | | 0.5 Degree | Reservoir | | Status | Reservoir Temp. °C | | |
|--|-------------------|------------|---|--------------------|----------------|--------------------|----------|--|
| Locality | Latitude Longitud | | Rock | Water ² | Status | Estimated | Measured | |
| Luzon and Neighboring Islands | | | | | | | | |
| Acupan, Benguet | 16.0 N | 120.5 E | | | р | >240 | | |
| Bacon-Manito, Sorsogon | 13.0 | 124.0 | Andesite/tuff breccia | | F | >300 | 326 | |
| Batong-Buhay, Mt. Province | 17.5 | 121.0 | | | | | | |
| Cagua, Cagayan | 18.0 | 122.0 | | | N | | | |
| Daklan, Benguet | 16.0 | 120.5 | Volcaniclastics | | Р | 1 | 283 | |
| Del Gallego-Iriga-Isarog, Camarines Sur | 13.5 | 123.0 | | | R | | | |
| rosin-Bulusan, Sorsogon | 12.5 | 124.0 | | | R | >300 | | |
| Mabini-Lemery, Batangas | 14.0 | 121.0 | | | N | - | | |
| Mainit-Sadanga Mt. Province | 17.5 | 121.0 | | - | N | | | |
| Makiling-Banahaw Laguna, Batangas | 13.5 | 121.0 | Andesite/pyroclastics/ volcaniclastics | | U | | 287-315 | |
| Marinduque Island | 13.0 | 122.0 | | | N | | | |
| Montelago-Naujan, Oriental Mindoro | 13.0 | 121.0 | | | N | | | |
| Mt. Labo Camarines Norte | 14.0 | 122.5 | | | R | >260 | | |
| Mt. Pinatubo Zambales | 15.5 | 120.0 | | | R | >300 | | |
| Tiwi, Albay | 13.5 | 123.5 | Andesite/pyroclastics | | U | | 260-315 | |
| Vasayas | | | | | | - 1 | | |
| Anahawan, Leyte | 10.0 | 125.0 | | | N | | | |
| Palinpinon-Dauin, Negros Oriental | 9.0 | 123.0 | Andesite/Diorite/ sedimentary units | | U | >300 | 320 | |
| Biliran, Leyte | 11.5 | 124.5 | Volcaniclastics/andesite | | р | >300 | 332 | |
| Burauen, Leyte | 10.5 | 125.0 | | | R | >300 | | |
| Tongonan, Leyte | 11.0 | 125.0 | Andesite | | U | | 320 | |
| Mambucal, Negros Occidental | 10.0 | 123.0 | Andesite/sedimentary units | | Р | >250 | | |
| Panay Island | 11.0 | 122.0 | | | N | | | |
| Mindanao/Palawan | | | | | | | (8) | |
| Balingasag, Misamis Oriental | 8.5 | 125.0 | | | N | | | |
| Malindang, Misamis Occidental | 8.0 | 123.5 | | | N | | | |
| Manat-Amacan, Davao del Norte | 7.0 | 126.0 | | 5.44 | Р | >267 | | |
| Mt. Apo-Kidapawan, Cotabato | 6.0 | 125.0 | | | R | >240 | | |
| Mr. Matutum, Cotabato | | | | | N | | | |
| Surigao, Surigao del Norte | 9.0 | 125.5 | | | N | | | |
| Palawan Island | 9.5 | 119.0 | | | N [.] | | | |

| T = Thermal gradient or other scientific p | urpose | E = Expl | oration | P = P | roduction | I = Injection | | |
|--|-------------------------------|----------------|------------------|---|------------------------|------------------------------|-------------------------------------|--|
| Locality (Foornote for comments) | Year Drilled ¹¹ | Well Number | Type of• Well | Total Depth (meters) ⁽²⁾ | Maximum Temp. °C | Flowing Enthalpy kJ/kg | Flow Rate kg/s ⁽³⁾ | |
| Tongonan Geothermal | Field, Leyte Geoth | ermal Project, | Tongonan, Or | moc City, Leyte | sland, Philip | pines | | |
| Lower Mahiao Sector | 1977 | 103 | P | 1407.2 | 312 | 1600 | 48 | |
| | 1978 | 1R10 | 1 | 1546.2 | 255 | - | Unteste | |
| | 1982 | 105d'** | Р | 1786.7 | 314 | 1324 | 118 | |
| | 1979 | 101 | Р | 1421.0 | 305 | 1977 | 57 | |
| | 1979 | 102 | Р | 1641.3 | 310 | 2000 | 39 | |
| | 1979 | 108 | Р | 1820.7 | 317 | 1970 | 25 | |
| | 1979 | 106 | Р | 1823.6 | 321 | 1953 | 22 | |
| | 1980 | 1R3 | 1 | 1903.0 | 270 | 1240 | 85 | |
| | 1982 | IR5D | 1 | 2398.1 | 280 | 1090 | 75 | |
| Lower Sambaloran Sector | 1977 | 202 | Р | 1896.9 | 304 | 1450 | 65 | |
| | 1979 | 208A"" | Р | 1997.6 | 316 | 2100 | 18 | |
| | 1980 | 209 A (*) | P | 2504.9 | 318 | 1800 | 84 | |
| | 1978 | 213 | P | 1602.7 | 308 | 1560 | 70 | |
| | 1979 | 212 | Р | 1519.0 | 313 | 1775 | 68 | |
| | 1979 | 214 | Р | 1992.4 | 290 | 1400 | 70 | |
| | 1979 | 2R2 | 1 | 1531.6 | 304 | 1775 | 30 | |
| | 1979 | 215 | Р | 1562.0 | . 303 | 1563 | 49 | |
| | 1981 | 2R4D | 1 | 2186.2 | 284 | 1366 | 75 | |
| | 1981 | 2R3D | 1 | 2272.5 | 270 | 1208 | 85 | |
| outh Sambaloran Sector | 1979 | 303 | E | 1942.0 | 280 | 1275 | 90 | |
| | 1982 | 301D | E | 2446.6 | 280 | 1319 | 102 | |
| Inner Mahing Samue | 1977 | 401(7) | E | 1942.1 | 323 | 2230 | 27 | |
| Jpper Mahiao Sector | 1977 | 404 | P | 1668.2 | 313 | 1940 | 28 | |
| | 1977 | 407 | P | 1605.4 | 316 | 1790 | 35 | |
| | 1978 | 406 | P | 1794.5 | 323 | 1870 | 40 | |
| | 1980 | 402 | E | 2373.0 | 263 | 1579 | 6 | |
| | 1980 | 405 | E | 2288.0 | 260 | 1300 | 96 | |
| | 1980 | 403 | E | 2464.9 | 296 | 1434 | 30 | |
| | 1980 | 408 | E | 2696.0 | 314 | 1378 | 11 | |
| | 1981 | 409 | P | 2399.8 | 311 | 1730 | 49 | |
| | 1981 | 410 | P | 2365.9 | 322 | 1900 | 29 | |
| | 1983 | 411D | E/P | 2795.0 | 292 | 1300 | 39 | |
| Mamban-Mahanagdong Sector | 1979 | MN-1 | E | 2486.9 | 199 | _ | Untester | |
| annout menaneguong oction | 1979 | MG-1 | E | 2335.0 | 282 | 1272 | 90 | |
| | 1981 | MG-2D | E | 2210.7 | 252 | 1160 | 100 | |
| | 1983 | MG-5D | E | 2703.7 | 300 | 1375 | 34 | |
| Malitbog Sector | 1978 | 501 | P | 1665.0 | 284 | 1273 | 114 | |
| Malitbog Sector | 1978 | 503 | P | 1985.7 | 306 | 1257 | 77 | |
| | 1979 | 502 | P | 1995.0 | 281 | 1160 | 53 | |
| | 1980 | 5R4 | E/1 | 2342.0 | 245 | 1133 | 42 | |
| | 1980 | 505D | E | 2647.8 | 273 | 0 | 0 | |
| | 1980 | 506D | E | 2647.8 | 275 | õ | 0 | |
| | 1981 | 5R7D | E/1 | 2887.1 | 262 | 1116 | 19 | |
| | 1981 | 508D | P | 2623.8 | 279 | 1168 | 80 | |
| | 1981 | 509 | P | 2361.3 | 265 | 1187 | 62 | |
| | 1981 | 510D | P | 2579.7 | 280 | 1218 | 65 | |
| | 1981 | 511D | P | 2538.8 | 287 | 1328 | 63 | |
| | 1982 | 515D | P | 2084.0 | 292 | 1330 | 102 | |
| | 1982 | 514 | P | 2750.3 | 319 | 1250 | 58 | |
| | 1982 | 513D | P | 2718.1 | 298 | 1269 | 38 | |

Table 4. Wells Drilled For Electrical Utilization of Geothermal Resources to January 1, 1985 (Does not include thermal gradient wells less than 100 m deep)

- 25 -Tolentino and Buñing

Table 4 Continued.

| Locality (Footnote for comments) | Year Drilled ⁽¹⁾ | Well Number | Type of* Well | Total Depth (meters) ⁽²⁾ | Maximum Temp. °C | Flowing Enthalpy kJ/kg | Flow Rate kg/s ¹¹ |
|--|--------------------------------|-------------------|------------------|---|------------------------|------------------------------|------------------------------------|
| Malitbog Sector (continued) | 1982 | SRID | I | 952.5 | 230 | 1040 | 100 |
| | 1982 | 516D | Р | 2787.5 | 286 | 1280 | 22 |
| Tongonan Geothermal Field | 1973 | TGE-7 | т | 576.9 | 148 | | |
| | 1974 | TGE-1 | т | 464.2 | 181 | | |
| | 1974 | TGE-2 | т | 362.5 | 80 | | |
| | 1974 | TGE-3 | т | 585.5 | 125 | | |
| | 1974 | TGE-5A | т | 420.6 | 194 | | |
| | 1974 | TGE-8 | т | 610.2 | 77 | | |
| | - 1975 | TGE-4 | т | 310.9 | 197 | | |
| | 1975 | TGE-6 | т | 615.7 | 138 | | |
| | 1975 | TGE-9 | т | 610.5 | 93 | | |
| | 1976 | TGE-10(*) | T/1 | 593.5 | 254 | | |
| | 1976 | TGE-11 | т | 620.5 | 113 | | |
| | Southern Negros Geothern | nal Project, Vale | encia, Negros | Oriental, Philip | opines | | |
| alinpinon 1 Sector | 1980 | OK-7 | Р | 2882.8 | 318 | 1410 | 86 |
| | 1980 | OK-9D | Р | 2543.0 | 322 | 1340 | 49 |
| | 1981 | OK-10D | Р | 2435.8 | 273 | 1350 | 51 |
| | 1981 | PN-13D | Р | 2697.1 | 317 | 1360 | 46 |
| | 1982 | PN-14 | P | 3077.1 | 312 | 1373 | 30 |
| | 1981 - | PN-15D | P | 2715.6 | 283 | 1150 | 79 |
| | 1982 | PN-16D | Р | 3104.7 | 326 | 1414 | 41 |
| | 1981 | PN-17D | Р | 2954.4 | 290 | 1070 | 54 |
| | 1982 | PN-18D | Р | 3147.1 | 306 | 1242 | 43 |
| | 1982 | PN-19D | Р | 3024.4 | 303 | 1328 | 47 |
| | 1982 | PN-20D | Р | 2690.9 | 330 | 1346 | 49 |
| | 1982 | PN-21D | Р | 2862.2 | 288 | 1023 | 39 |
| | 1982 | PN-22D | Р | 2698.6 | 318 | 1296 | 49 |
| | 1982 | PN-23D(12) | Р | 2878.9 | 323 | 1313 | 79 |
| | 1982 | PN-24D | Р | 3105.9 | 319 | 1387 | 26 |
| | 1982 | PN-26 | P | 2773.8 | 309 | 1330 | 95 |
| | 1983 | PN-27D | Р | 2860.2 | 291 303 | 1353 1350 | 72 59 |
| | 1983 | PN-28 | P | 2893.2 | 299 | 1250 | 65 |
| | 1983 | PN-29D | P P | 2808.0 2920.7 | 312 | 1239 | 54 |
| | 1983 | PN-30D | P | 2695.5 | 265 | 1728 | 53 |
| | 1983 1981 | PN-31D OK-12D | F E/1 | 2666.8 | 297 | 1720 | 142 |
| | 1981 | PN-IRD | 1 | 2941.4 | 278 | | 143 |
| | 1982 | PN-IRD | 1 | 3394.0 | 304 | | 46 |
| | 1982 | PN-3RD | 1 | 3132.4 | 294 | | Unteste |
| | 1982 | PN-4RD | 1 | 3085.1 | 284 | | 130 |
| | 1983 | PN-5RD | 1 | 2540.5 | 235 | | 54 |
| | 1983 | PN-6RD | 1 | 2589.3 | 252 | | 147 |
| | 1983 | PN-7RD | 1 | 2562.0 | 266 | | 152 |
| | 1983 | PN-8RD | 1 | 3046.7 | 291 | | 107 |
| | 1983 | PN-9RD | 1 | 3039.5 | 267 | | 96 |
| alinpinon II Sector | 1978 | OK-5 | E | 1975.2 | 308 | 2000 | 32 |
| | 1980 | OK-6 | E | 2770.8 | 285 | 1280 | .80 |
| | 1983 | OK-8RD | E/I | 2436.9 | 274 | | Untester |
| | 1981 | OK-11D | E | 2461.0 | 274 | 1100 | 0 |
| | 1981 | SG-1 | E | 2762.8 | 277 | 1150 | 53 |
| | 1981 | SG-2 | E | 2944.6 | 283 | 1275 | 85 |
| | 1983 | SG-3D | E | 2642.2 | 281 | 1263 | 73 |
| | 1982 | NJ-1D | E | 2848.5 | 285 | | No MTI |
| | 1982 | NJ-2D | E | 2892.2 | 279 | | 0 |

Table 4 Continued.

| | | | 100 | | | | |
|---|--|------------------|------------------|---|------------------------|------------------------------|-------------------------------------|
| Locality (Footnote for comments) | Year Drilled ⁽¹⁾ | Well Number | Type of* Well | Total Depth (meters) ⁽²⁾ | Maximum Temp. °C | Flowing Enthalpy kJ/kg | Flow Rate kg/s ⁽³⁾ |
| and the start second | | | | | | | |
| Palinpinon II Sector (continued) | 1983 | NJ-3D | E | 2693.4 | 263 | 1269 | 88 |
| | 1983 | NJ-4D | E | 2760.9 | 282 | 1140 | 54 |
| | 1983 | NJ-5D | E | 2781.9 | 298 | 1248 | 52 |
| | 1983 | NJ-6D | Р | 2600.5 | 288 | | Untested |
| | 1983 | NJ-7D | Р | 2836.6 | 273 | | Untested |
| | 1983 | NJ-8D | Р | 2922.4 | 280 | | Untested |
| Other Southern Negros Wells | 1976 | N-1 | E | 603.3 | 206 | 845 | 26 |
| | 1976 | N-2 | E | 610.5 | 1,75 | 415 | 5 |
| | 1978 | N-3 | E | 970.9 | 240 | 1103 | 40 |
| | 1978 | OK-1 | E | 1978.9 | 190 | | 0 |
| | 1978 | OK-2 | É | 1164.4 | 254 | 1420 | 25 |
| | 1978 | OK-3 | E | 1521.8 | 224 | | 0 |
| | 1978 | OK-4 | E | 2130.0 | 299 | | 0 |
| | 1983 | PN-25D | E | 3329.3 | 293 | | 0 |
| | | DN-1 | E | 2623.6 | 240 | 806 | 46 |
| | | DN-2 | E | 2670.2 | 198 - | | 0 |
| Bacon-Manito Geothe | rmal Project, Bounda | ary of Albay and | Sorsogon Pr | ovinces, Bicol F | Peninsula, Phili | ppines | |
| | 1979 | MAN-1 | Е | 1367.8 | 214 | | 0 |
| | 1979 | MAN-2 | E | 1636.7 | 248 | | 0 |
| | 1981 | CN-1 | E | 2553.1 | 269 | 1280 | 100 |
| | 1981 | IM-1 | E | 2583.0 | 252 | 2050 | 77 |
| | 1981 | PB-1A | E | 2662.1 | 254 | | 0 |
| | 1982 | CN-2D | E | 1708.1 | 237 | 1320 | 11 |
| | 1982 | PAL-1 | Р | 2480.4 | 274 | 1110 | 46 |
| | 1982 | PAL-2D | P | 2707.6 | 293 | 1910 | 29 |
| * | 1983 | PAL-3D | Р | 2154.7 | 282 | 1330 | 52 |
| | 1983 | PAL-4D | Р | 2641.1 | 302 | 1420 | 36 |
| | 1983 | PAL-5D | E | 2761.6 | 268 | 1200 | 47 |
| | 1983 | PAL-6D | E | 2833.9 | 274 | 1590 | 10 |
| | 1983 | PAL-8D | Р | 2973.0 | 306 | 1700 | 82 |
| | 1983 | PAL-7D | Р | 2153.2 | 268 | 1300 | 24 |
| | 1983 | PAL-IRD | 1 | 1852.0 | 252 | | Untested |
| | 1984 | PAL-2RD | 1 | 1517.9 | 238 | | Untested |
| | 1984 | PAL-9D | E/P | 2409.3 | 258 | 1235 | 27 |
| | 1984 | PAL-10D | E/P | 2485.1 | 325 | 1361 | 1122 |
| | 1984 | PAL-3RD | 1 | 2103.5 | | | 42 Untested |
| | Biliran Geother | mal Project, Bil | iran Island, P | hilippines | | | |
| | Contraction and another production of | BN-1 | E | 2424.4 | 254 | | 16 |
| | | BN-2 | E | 2439.8 | 210 | 983 | 25 |
| | | BN-3 | E | 2469.6 | 332 | 1824 | 23 |
| | Daklan Geotherm | al Project, Beng | uet Province, | Philippines | * | | |
| | | DK-1A | Е | 2692.5 | 284 | 1285 | 14 |
| | | DK-2 | Е | 1622.3 | 209 | | 0 |
| | 1981 | DK-3 | Е | 2743.1 | 246 | | 0 |
| | 1981 | DK-4 | E | 2748.0 | 286 | | 0 |
| | | DK-5 | Е | 2836.9 | 260 | | 0 |
| Northern | Negros (Mambucal) | Geothermal P | roject, Negro | s Occidental, Ph | ilippines | | |
| | and the second sec | MC-1 | E | 1220 | 189 | | 0 |
| | | MC-2 | E | 1433 | 169 | | 0 |
| | | | | | | | |
| | | | | | | | |

.

- 27 -Tolentino and Buiing

Table 4 Continued.

| Locality (Footnote for comments) | Year Drilled" | Well Number | Type of* Well | Total Depth (meters) ⁽²⁾ | Maximum Temp. °C | Flowing Enthalpy kJ/kg | Flow Rate kg/s ⁽¹⁾ |
|--|------------------|-----------------|------------------|---|------------------------|------------------------------|-------------------------------------|
| Dava | o (Manat-Amacan) | Geothermal Proj | ect Davan de | 1 | pines | | |
| | 1977 | TGH-1 | T | 137 | 29 | | 0 |
| | 1977 | TGH-3 | T | 198 | 34 | | 0 |
| | 1977 | TGH-5 | T | 121 | 92 | | 0 |
| | 1977 | TGH-6 | т | 153 | 71 | | 0 |
| | 1977 | TGH-9 | т | 183 | 29 | | 0 |
| | 1977 | TGH-11 | T | 129 | 29 | | 0 |
| | 1977 | TGH-12 | т | 128 | 24 | | 0 |
| | 1977 | TGH-13 | т | 126 | 70 | | 0 |
| | 1979 | TGH-14 | т | 244 | 52 | | 0 |
| | 1979 | TGH-15 | т | 244 | 24 | | 0 |
| | 1979 | TGH-16 | т | 146 | 32 | | 0 |
| | 1979 | TGH-17 | т | 232 | 32 | | 0 |
| | 1979 | TGH-18 | т | 244 | 53 | | 0 |
| | 1979 | TGH-19 | т | 244 | 58 | | 0 |
| | 1979 | TGH-20 | Τ. | 245 | 57 | | 0 |
| | 1978 | MANAT-1 | Е | 1067 | 104 | | 0 |
| | 1978 | MANAT-2 | E | 957.3 | 98 | | 0 |
| | 1978 | PANI- | | | | | |
| | | BASAN-1 | E | 919.2 | 48 | | 0 |
| | 1983 | AMACAN-1 | E | 2692.4 | 267 | 1610 | 5 |
| | | Tiwi Contract | Area | | | | |
| Vaglagbong | 1975 | 7 | | 2743.20 | 275 | | 45 |
| | ()//) | 9 | | 1847.09 | 287 | | 54 |
| | | 10 | | 579.12 | 252 | | 36 |
| | | 11 | | 1584.96 | 273 | | 87 |
| | | 12 | | 1798.93 | 283 | | 58 |
| | 1976 | 13 | | 2033.02 | 279 | | 41 |
| | | 14 | | 2276.86 | 294 | | 54 |
| | | 15 | | 2888.89 | 276 | | 40 |
| | | 16 | | 712.01 | 289 | | 165 |
| | | 17 | | 1699.87 | 231 | | 19 |
| | | 18 | | 15,24.00 | 281 | | 150 |
| | | 19 | | 1379.83 | 285 | | 133 |
| | 1977 | 20 | | 2168.96 | 284 | | 36 |
| | | 21 | | 886.97 | 283 | | 55 |
| | | 22 | | 2275.03 | 264 | | 68 |
| | | 23 | | 2268.63 | 277 | | 67 |
| | | 24 | | 1674.88 | 277 | | 104 |
| | | 25 | | 2133.60 | 281 | | 16 |
| | | 26 | | 2129.03 | 274 | | 51 |
| | * | 27 | | 2118.36 | 275 | | 107 |
| | 1978 | 28 | | 2164.99 | 307 | | 82 |
| | | 29 | | 2316.48 | 279 | | 9 |
| | | 30 | | 1514.86 | 297 | | 127 |
| | | 31 | | 1293.27 | 307 | | 169 |
| | | 32 | | 2200.05 | 293 | | 62 |
| | | 33 | | 2096.11 | | | 73 |
| | 1979 | 34 | | 1558.75 | 229 | | 3 54 |
| | | 35 | | 2112.26 | 300 | | |
| | | 36 | | 1608.73 | 274 | | 43 |
| | | 37 | | 492.56 | 274 289 | | 44 |
| | | 38 | | 1127.76 | | | |
| | | 39 | | 1234.44 | 256 | | 31 |

6

| - | 28 | - |
|---|----|---|
| | | |

Table 4 Continued.

| Locality (Footnote for comments) | Year Drilled ⁽¹⁾ | Well Number | Type of* Well | Total Depth (meters) ⁽²⁾ | Maximum Temp. °C | Flowing Enthalpy kJ/kg | Flow Rate kg/s ⁽³⁾ |
|--|--------------------------------|----------------|------------------|---|------------------------|------------------------------|-------------------------------------|
| Naglagbong (continued) | | 40 | | 1219.20 | 277 | | 26 |
| , a a | | 41 | | 479.76 | 230 | | 33 |
| | | 43 | | 1263.70 | 284 | | 6 |
| | | 44 | | 772.06 | 285 | | 54 |
| | | 45 | | 759.26 | 234 | | 15 |
| | | 46 | | 1593.80 | 242 | | 24 |
| | | 47 | | 1335.33 | 294 | | 65 |
| | 1980 | 48 | | 1354.84 | 288 | | 46 |
| | 1980 | 49 | | 1190.24 | 286 | | 45 |
| | | 50 | | 635.51 | 266 | | 59 |
| | 1002 | | | | 279 | | 21 |
| | 1982 | 51 | | 1219.20 | | | |
| | 1983 | 52 | | 1414.27 | 273 | | 18 |
| | 1980 | 53 | | 907.39 | 218 | | 30 |
| | | 54 | | 893.67 | 269 | | 171 |
| | 1982 | 55 | | 1173.48 | 241 | | 31 |
| | 1980 | 56 | | 2170.48 | 282 | | 34 |
| | 1982 | 57 | | 255.12 | 206 | | 33 - |
| | 1981 | 58 | | 198.12 | 206 | | 4 |
| | | 59 | | 647.70 | 246 | | 86 |
| | | 60 | | 731.52 | 235 | | 18 |
| | 1981 | 62 | | 897.03 | 257 | | 8 |
| | | 63 | | 570.59 | 231 | | 24 |
| | 1982 | 64 | | 936.35 | 227 | | 15 |
| | 1983 | 65 | | 1233.22 | 274 | | 9 |
| Bariis | 1981 | 1 | | 1751.38 | 195 | | 11 |
| | | 2 | | 2252.78 | 302 | | 10 |
| | | 3 | | 2489.61 | 319 | | 144 |
| Sadurong | 1982 | 1 | | 1200.91 | 239 | | 102 |
| Kapipihan | 1979 | 1 | | 1476.15 | 272 | | 74 |
| | | 2 | | 1449.02 | 278 | | 32 |
| | | 3 | | 1787.65 | 296 | | 13 |
| | | 4 | | 2118.97 | 284 | | 70 |
| | 1980 | 5 | | 1260.04 | 292 | | 36 |
| | | 6 | | 1928.16 | 278 | | 39 |
| | | 10 | | 1200.91 | 291 | | 12 |
| | | 11 | | 1130.20 | 273 | | 107 |
| | | 12 | | 1363.37 | 288 | | 29 |
| | | 13 | | 1307.59 | 287 | | 19 |
| | 1981 | 16 | | 1169.52 | 290 | | 30 |
| | 1980 | 17 | | 938.17 | 266 | | 28 |
| | 1700 | 18 | | 1454.51 | 291 | | 23 |
| | 1001 | | | 1216.15 | 256 | | 18 |
| | 1981 | 19 | | | | | |
| | 1000 | 20 | | 1428.90 | 269 | | 28 |
| | 1980 | 21 | | 1714.50 | 293 | | 61 |
| | 1981 | 22 | | 1691.34 | 288 | | 37 |
| | | 24 | | 1655.67 | 248 | | 27 |
| | | 25 | | 1658.42 | 270 | | 46 |
| | 1980 | 27 | | 1364.89 | 257 | | 68 |
| Matalibong | 1980 | 1 | | 1316.43 | 260 | | 74 |
| | 1983 | 2 | | 2782.82 | 267 | | 7 |
| | 1981 | 3 | | 1242.36 | 294 | | 30 |
| | 1980 | 8 | | 1065.89 | 272 | | 24 |
| | 1981 | 14 | | 2688.34 | 284 | | 36 |
| | | 15 | | 1203.96 | 298 | | 37 |
| | | 17 | | 2413.10 | 297 | | 92 |

- 29 -Tolentino and Buñing

Table 4 Continued.

| Locality (Footnote for comments) | Year Drilled ⁽¹⁾ | Well Number | Type of* Well | Total Depth (meters) ⁽²⁾ | Maximum Temp. °C | Flowing Enthalpy kJ/kg | Flow Rate kg/s' |
|---|--------------------------------|----------------|------------------|---|------------------------|------------------------------|-----------------------|
| and the second secon | N | Mak-Ban Conti | ract Area | | | | |
| Bulalo | | 1 | | | 313 | | 59 |
| | 1975 | 2 | 1 | 2423.16 | 283 | | |
| | | 3A | | 987.25 | 284 | | 43 |
| | | 4 | 1 | 2502.41 | 313 | | |
| | 1976 | 5 | 1 | 2457.91 | 269 | | |
| | 1976 | 6 | | 906.48 | 279 | | 128 |
| | | 7 | | 1909.57 | 329 | | 45 |
| | | 8 | | 1402.08 | 311 | | 43 |
| | | 9 | | 1224.08 | 274 | | 47 |
| | | 10 | | 1678.53 | 334 | | 50 |
| | | 11 | | 1061.92 | 293 | | 64 |
| | 1977 | 12 | | 2133.60 | 325 | | 38 |
| | | 13 | | 1057.66 | 290 | | 65 |
| | | 14 | | 1121.66 | 284 | | 65 |
| 4.54 | 1.2 | 15 | | 2669.44 | 331 | | 38 |
| | | 16 | | 1563.01 | 266 | | 56 |
| | | 17 | | 2259.79 | 332 | | 17 |
| | | 18 | 1 | 2600.25 | 328 | | |
| | | 19 | | 2874.57 | 346 | | 10 |
| | | 20 | | 954.33 | 269 | | 24 |
| | 1978 | 21 | | 1786.13 | 324 | | 40 |
| | | 22 | | 2688.34 | 311 | | 9 |
| | | 23 | | 992.43 | 252 | | 28 |
| | | 24 | | 1723.95 | | | 9 |
| | | 25 | | 1671.83 | 258 | | 0 |
| | | 26 | | 875.69 | 267 | | 23 |
| | | 27 | | 1629.77 | 306 | | 79 |
| | | 28 | | 1879.40 | 279 | | 47 |
| | | 29 | | 1920.24 | 317 | | 42 |
| | | 30 | | 2861.46 | 241 | | 0 |
| | 1979 | 31A | 1 | 2798.98 | 264 | | |
| | | 32 | 1 | 2485.64 | 324 | | |
| | | 33 | 1 | 2670.05 | 282 | | |
| | | 34 | | 2449.37 | 319 | | 55 |
| | | 35 | | 1965.35 | 317 | | 19 |
| | | 36 | | 1559.36 | 276 | | 12 |
| | | 37 | I | 2377.44 | 301 | | |
| | | 38 | | 1889.76 | 326 | | 36 |
| | | 39 | | 1597.15 | 288 | | 35 |
| | | 40 | | 2087.88 | 313 | | 49 |
| | | 41 | | 2065.02 | 275 | | 75 |
| | | 42 | | 1266.14 | 267 | | 51 |
| | | 43 | 1 | 1607.82 | 304 | | 1210 |
| | | 44 | | 2223.21 | 296 | | 53 |
| | | 45 | | 2415.24 | 333 | | 79 |
| | | 46 | | 2255.52 | 303 | | 25 |
| | | 47 | | 1605.08 | 308 | | 14 |
| | | 48 | 1 | 2353.06 | 202 | | 10 |
| | | 49 | | 1384.10 | 323 | | 69 |
| | | 50 | 1 | 2816.66 | 274 | | 31 |
| | | 51 | | 1756.26 | 288 | | 36 |
| | 1980 | 52 | | 1606.30 | 293 | | 11 |
| | | 53 | 201 | 2819.10 | 326 | | 35 |
| | | 54 | 1 | 1374.65 | 267 | | |

Table 4 Continued.

| Locality (Footnote for comments) | Year Drilled ⁽¹⁾ | Well Number | Type of* Well | Total Depth (meters) ⁽²⁾ | Maximum Temp. °C | Flowing Enthalpy kJ/kg | Flow Rate kg/s' |
|--|--------------------------------|----------------|------------------|---|------------------------|------------------------------|-----------------------|
| Bulalo (continued) | | 55 | | 2848.05 | 321 | | 34 |
| | 1981 | 56 | | 2599.33 | 305 | | 71 |
| | 1980 | 57 | 1 | 2915.41 | 306 | | |
| | 1980 | 58 | 1 | 2894.38 | 318 . | | |
| | | 59 | | 2946.50 | 319 | | 35 |
| | | 60 | | 1022.60 | 278 | | 68 |
| | | 61 | | 2510.33 | 317 | | 20 |
| | 1982 | 62 | | 1503.88 | 277 | | 29 |
| | 1980 | 64 | - | 6555.32 | 259 | | 27 |
| * | 1982 | 65 | | 3140.05 | 324 | | 30 |
| | | 67 | | 2694.74 | 312 | | 30 39 30 0 |
| | 1980 | 71 | | 1761.74 | 302 | | 30 |
| | 1981 | 75 | | 2764.23 | 283 | | |
| | | 76 | | 2370.12 | 267 | | 66 |
| | | 79 | | 1280.46 | 293 | | 6 |

ADDITIONAL INFORMATION TO TABLE 4

(Applicable only to wells in Leyte, So. Negros, Bacon-Manito, Biliran, Daklan, Northern Negros, and Davao Geothermal Projects of PNOC-EDC.)

 Year Drilled — The years quoted indicate the year each well was completed.

 Total Depth — All depths quoted are true vertical depths measured from the casing head flange. These depths were measured during the completion of each well.

3. Flow Rate — The flow rates quoted were measured while the wells were being tested under full-bore discharge condition. Flow rates of injection wells are injection capacities, as against the discharge flow rates of production wells.

4. Well 105 was first completed on October 16, 1978 at a depth of 1796 m. It is basically an exploration/production well, but it was also used for low-temperature injection testing (flash temperature \approx 120°C), using wells 101, 102 and 103 as injectors.

In November 1981, the well was redischarged. Its output, however, dropped from its rated capacity of 15MWe to about 5MWe, until it subsequently died down. Downhole surveys (go-devil and caliper) indicated a total blockage within the production casing (silica deposits).

The well was re-drilled (side-tracked) and completed on February 15, 1982 at a depth of 1786.7 m. Thus, it was renamed 105D to indicate that it is now a directional well. It is now one of the wells supplying steam to the Tongonan I 112.5 MWe Power Plant.

5. Well 208 was originally drilled as an exploration well in the northeastern portion of the Lower Sambaloran Sector, Tongonan Geothermal Field. It was completed on May 13, 1978 at a depth of 834.6 m. The well did not register good temperatures and injectivity although it produced about 3.6 MWe. In

the hope of finding better permeability, it was deepened and completed on February 24, 1979 at a depth of 1997.6 m. It was then renamed 208A to indicate deepening of an original bore.

6. Well 209 basically underwent the same deepening process as 208A. It turned out to be one of the best producers in the Tongonan Geothermal Field after its second completion. It is now one of the wells supplying steam to the Tongonan I Power Plant with a rated capacity (full-bore opening) of 18 MWe.

7. Well 401 was the first deep exploratory well drilled in Tongonan. It turned out also to be the first commercial producer in this field. Six months after its completion, it was hooked up to a 3-MWe noncondensing power plant in the project. It supplied wet steam to this pilot plant from July 1977 until the middle of 1983 when the 112.5 MWe Tongonan I Power Plant was commissioned for commercial utilization.

8. TGE-10 was renamed 4R1 when it was utilized as an injection well for effluents from 401 and the 3 MWe pilot plant.

9. Tongonan Geothermal Field has 115.5 MWe installed capacity on 3 x 37.5 MWe Mitsubishi turbines (Tongonán I) and 1 x 3 MWe Fuji noncondensing type turbine generator (pilot plant).

On the Tongonan I, there are 12 production and five injection wells on line. Of the 12 production wells, nine operate for base load and three can be operated for peak load with allowance for contingency.

With the three turbines in operation, the nine base-load-operated wells deliver 440 tons/hour of steam to generate 25 MWe, while the three other production wells can supply additional steam to generate a total of 45 MWe, which is the current average peak load of the plant.

The 3-MWe pilot plant has been put on standby operation since the commissioning of Tongonan I.

This plant, nevertheless, used to supply electricity to Ormoc City and the nearby localities, including the Tongonan field's base camp.

10. Tongonan I Production Wells: 101, 102, 103, 105D, 106, 108, 202, 209A, 212, 213, 214, 215.

11. Tongonan I Reinjection Wells: 1R3, 1R5D, 2R2, 2R3D, 2R4D.

12. During PN-23D's MTD tests, its mass flow was 230 tons/hour. Bore output measurements during commercial operation (when the well was cut into the Palinpinon I steam gathering system), however, indicated a mass flow of 286 tons/hour. The bore output data also suggested an improvement in its permeability. 13. Palinpinon I is PNOC's second geothermal field developed for electrical power generation. The same name has been adopted for the corresponding 112.5 MWe power plant of the National Power Corporation. Twenty one production and ten injection wells are hooked up to this plant.

14. Palinpinon I Production Wells: OK-7, OK-9D, OK-10D, PN-13D, PN-14, PN-15D, PN-16D, PN-17D, PN-18D, PN-19D, PN-20D, PN-21D, PN-22D, PN0-23D, PN-24D, PN-26, PN-27D, PN-28, PN-29D, PN-30D, PN-31D.

15. Palinpinon I Injection Wells: OK-12D, PN-1RD, PN-2RD, PN-3RD, PN-4RD, PN-5RD, PN-6RD, PN-7RD, PN-8RD, PN-9RD.

| Table 5. Well | s Drilled For Direct Heat Utilization of Geothermal Resources to January 1, 1985 |
|---------------|--|
| | (Does not include thermal gradient wells less than 100 m deep) |

*Type or purpose of well and manner of production (Uses one symbol from column (1) and one from column (2)

| (1) | (2) |
|--|--------------|
| T = Thermal gradient or other scientific purpose | A = Artesian |
| E = Exploration | P = Pumped |
| P = Production | F = Flashing |
| I = Injection | |

C = Combined electrical and direct use

** For wellhead temperatures less than 100°C, temperatures in °C are multiplied by 4.1868 to obtain the enthalpy.

| Locality (Footnote for comments) | Year Drilled | Well Number | Type of* Well (1) (2) | Total Depth (meters) | Maximum Temp. °C | Flowing Enthalpy kJ/kg | Flow Rate kg/s |
|--|-----------------|----------------|-----------------------------|----------------------------|------------------------|------------------------------|----------------------|
| Malangto, Bacon | 1982 | MO-1 | E-F | 1570.8 | 223 | | 34 |
| Albay Province | 1982 | MO-2 | E-F | 1093.9 | 216 | | 57 |
| | 1984 | MO-3 | E-F | 1200.2 | 218 | | 18 |
| Tiwi, Albay | 1968 | CV-T-7 | E-A | 212.0 | 154 | | 1 |
| Lemergy, Batangas | 1979 | DDH-1 | E | 166.2 | 90 | | nil |
| Mabini, Batangas | 1981 | DDH-1 | F | 330.0 | 118 | | nil |

| | | | | (6) Private Industry | | | | | |
|------|------------------------------------|-----|-----|----------------------|------|-----|--|--|--|
| | (Professional Man Years of Effort) | | | | | | | | |
| Year | . (1) | (2) | (3) | (4) | (5) | (6) | | | |
| 1975 | 16 | 30 | | 6 | | 12 | | | |
| 1978 | 83 | 101 | | 13 | . 11 | 38 | | | |
| 1980 | 171 | 204 | | 22 | 20 | 80 | | | |
| 1981 | 200 | 34 | | 35 | 34 | 73 | | | |
| 1982 | 217 | 33 | | 49 | 36 | 75 | | | |
| 1983 | 311 | 130 | · · | 32 | 41 | 68 | | | |
| 1984 | 308 | 130 | | 11 | 40 | 67 | | | |
| 1985 | 308 | 22 | | 5 | 26 | | | | |

Table 6. Allocation of Professional Personnel to Geothermal Activities (Restricted to personnel with a university degree)

(4) Paid Foreign Consultants(5) Contributed Through Foreign Aid Programs

(1) Government
 (2) Public Utilities

APPENDIX B

| Fig. 1 | - | PNOC-EDC Geothermal Development Module |
|---------|---|--|
| Table 1 | - | Installed Generation Capacities, 1985–1993 (PNOC-EDC Update, 7/21/85) |
| Table 2 | - | Geothermal Development Project (Level of Investment for a 110-MW Development). PNOC-EDC Update, 7/16/85 |
| Table 3 | - | Typical Geothermal Project Costs at 1985 Price Level (PNOC-EDC Update, 7/15/85) |
| Table 4 | - | Comparative Summary, Geothermal Versus Other Alternatives, Country Economics (PNOC-EDC Update, 7/20/85) |

PNOC-EDC Geothermal development module

| ACTIVITIES | YEAR1 | YEAR2 | YEAR 3 | YEAR4 | YEAR5 | YEAR 6 | YEAR7 |
|---|-------|-------|--------|-------|-------|--------|-------|
| PRELIMINARY RECONNAISSANCE | | - | | | | | |
| EXPLORATION DRILLING | - | | | | | | |
| FEASIBILITY STUDY PREPARATION | | | | - | | | |
| PRODUCTION & REINJECTION DRILLING | | | | | - | | |
| PIPELINE DESIGN | | | | | | | |
| BID DOCUMENT PREPARATION & AWARD | | | - | | | | |
| CONSTRUCTION & PIPELINE INSTALLATION | | | | | | | _ |
| TESTING & COMMISSIONING | | | | | | | |

Figure 1

INSTALLED GENERATION CAPACITIES 1985 - 1993 (IN MW)

| PLANT TYPE | 1985 | 1986 | 1989 | 1990 | 1991 | 1992 | 1993 |
|----------------------------|---------|---------|---------|---------|---------|---------|---------|
| HYDRO | 1,859.0 | 2,114.0 | 2,194.0 | 2,194.0 | 2,194.0 | 2,194.0 | 2,442.0 |
| GEOTHERMAL | | | | | | | |
| PGI | 660.0 | 660.0 | 660.0 | 660.0 | 660.0 | 660.0 | 660.0 |
| EDC | 234.0 | 234.0 | 271.5 | | 419.0 | 456.5 | 494.0 |
| SUB-TOTAL | 894.0 | 894.0 | 931.5 | 1,041.5 | 1,079.0 | 1,116.5 | 1,154.0 |
| COAL THERMAL | 360.0 | 415.0 | 415.0 | 415.0 | 415.0 | 415.0 | 415.0 |
| NUCLEAR | 620.0 | 620.0 | 620.0 | 620.0 | 620.0 | 620.0 | 620.0 |
| OIL THERMAL | 1,925.0 | 1,925.0 | 1,925.0 | 1,925.0 | 1,925.0 | 1,925.0 | 1,925.0 |
| DIESEL | 561.2 | 587.2 | 628.9 | 628.9 | 628,9 | 596.9 | 596.9 |
| OTHERS | | | | | | | |
| LUZON | - | - | - | - | - | 200.0 | 300.0 |
| MINDANAO | - | - | | | 100.0 | 200.0 | 200.0 |
| SUB-TOTAL | | | | | _100.0 | _400.0 | 500.0 |
| TOTAL | 6,219.2 | 6,555.2 | 6,714.4 | 6,824.4 | 6,961.9 | 7,267.4 | 7,652.9 |
| PNOC-EDC Update 7.21.85 | | | | | | | |

- 35 -

GEOTHERMAL DEVELOPMENT PROJECT 110 MW Plant Cost Breakdown

| | COST PER YEAR (M\$) | COST PER ACTIVITY (M\$) | ACTIVITY UNITS | FOR SEV | |) YEARS |
|--|------------------------------|----------------------------------|--|-----------------------|-----------|-----------------------|
| WELL DRILLING | | | | | | |
| Drilling Operations Rig Relocation General Expense | | 1,866.67 50.00 200.28/well | 20 - 40 wells 1 relocation/well 20 - 40 wells | 37.33 1.00 4.00 | | 74.66 2.00 8.00 |
| FIELD DEVELOPMENT | | | | | | |
| Road Construction Site Preparation Others | 37 3. 32 | 32.63/km 22.63/cellar | 0.5 to 1.5 km/well 1 cellar per well | 0.33 0.45 | 2.61 | 1.96 0.90 |
| GEOLOGICAL & GEOSCIENTIFIC | | | | | | |
| Geological Survey Explo Geochem Geophysics | | 0.022 0.022 | 300 - 900 sq. km. 300 - 900 sq. km. | 0.01 | - | 0.02 |
| SRS VES Gravity | | 0.059 0.202 0.003 | 300 - 1,000 stations 40 - 70 stations 250 - 300 stations | 0.02 | 0.01 | 0.06 0.02 |
| Well Logging Others | 138.31 | 0.842 | 20 - 40 wells | 0.02 | 0.97 | 0.03 |
| WELL DEVELOPMENT | | | | | | |
| Well Testing Well Maintenance Others | 28.10 42.84 124.84 | 18.21/well 1.05/well | 20 - 40 wells 20 - 40 wells | 0.56 0.32 | - 0.87 | 0.93 0.34 |
| STEAM GATHERING SYSTEM | | 19,208-24,500/sys | tem | 19.21 | - | 24.50 |
| TECHNICAL ASSISTANCE & TRAINING | | 1,091- 2,176/pro; | ject | 1.09 | - | 2.18 |
| T O T A L PNOC-EDC Update 7.16.85 | | | | 68.82 | • | 120.08 |

- 36 -

TYPICAL GEOTHERMAL PROJECT COSTS

| 2 | 100 | | 85 PRICE LEV ion US Dolla | | | | | |
|----------------------------|-------|-------|------------------------------|-------|--------|--------|--------|--------|
| | 1 | 2 | 3 | 4 | _5 | _6 | 7 | TOTAL |
| GENERAL & ADMINISTRATIVE | 0.045 | 0.284 | 0.408 | 9.832 | 1.601 | 2.993 | 1.977 | 8.140 |
| GEOLOGICAL & GEOSCIENTIFIC | 0.002 | 0.029 | 0.092 | 0,034 | 0.083 | 0.169 | .0.063 | 0.472 |
| FIELD DEVELOPMENT | 0.004 | 0.384 | 0.419 | 0.474 | 0.637 | 1.162 | 0.349 | 3.429 |
| WELL DRILLING | 0.754 | 0.033 | 2.501 | 4.075 | 12.900 | 25.875 | 13.804 | 59.942 |
| WELL DEVELOPMENT | 0.002 | 0.005 | 0.043 | 0.134 | 0.371 | 0.737 | 0.275 | 1.567 |
| TECHNICAL ASSISTANCE | - | - | - | - | 0.417 | 0.446 | 0.228 | 1.091 |
| STEAM GATHERING SYSTEM | - | - | - | - | 0.160 | 12.581 | 6.467 | 19.208 |
| OFFICE FACILITIES | | | | - | 0.021 | 0.449 | 0.778 | 1.248 |
| TOTAL | 0.807 | 0.735 | 3.463 | 5.549 | 16.190 | 44.412 | 23.941 | 95.097 |
| NO. OF WELLS | 2 | 1 | 5 | 3 | 6 | 14 | 9 | 40 |
| For Hook-up | - | - | 1 | 3 | 6 | 14 | 9 | 33 |
| Not For Hook-up | 2 | 1 | 4 | - | - | - | - | 7 |
| | | | | | | | | |

PNOC-EDC Update 7.15.85 - 37 -

COMPARATIVE SUMMARY GEOTHERMAL VS OTHER ALTERNATIVES COUNTRY ECONOMICS

| | INVESTMENT | FUEL COST MILLS/KWH | ELECTRICITY COST MILLS/KWH |
|------------|---------------------|------------------------|-------------------------------|
| GEOTHERMAL | \$600/KW - \$800/KW | 25 - 28 | 38 - 45 |
| COAL | \$1,200/KW | 20 - 22 | 47 - 49 |
| NUCLEAR* | \$3,000/KW | 8 | 72 |
| HYDRO | \$2,500/KW | - | 45 |
| 01L | \$1,000/KW | 45 | 67 |

*Bataan Nuclear Plant PNOC-EDC Update 7.20.85

THE TRAINING PROGRAM IN GEOTHERMAL TECHNOLOGY OF PHILIPPINE NATIONAL OIL COMPANY'S ENERGY DEVELOPMENT CORPORATION

Bernardo S. Tolentino¹ Geothermal Division PNOC-Energy Development Corporation

INTRODUCTION

Barely 9 years after the Philippine National Oil Company-Energy Development Corporation (PNOC-EDC) started serious exploration of the known geothermal resources of the Philippines, the country can now speak of a fast-growing number of Filipino specialists in the field of geothermal technology.

Initially, the country depended mostly on foreign consultants every inch of the way. However, PNOC-EDC, the lead government firm for the exploration and development of geothermal energy in the country, judiciously adopted, even in the yet early years of the program, a technology transfer scheme which is now showing signs that the Filipinos are indeed becoming increasingly self-reliant in the geothermal development field.

From over 30 Philippine-based and Auckland-based New Zealander consultants during the late 70's, PNOC-EDC has reduced this level to 10 bodies in 1984, with further reduction to 2 foreseeable at the start of 1986. The Government of New Zealand, recognizing the increasing technical capability of the Filipinos will terminate the consultancy portion of the Bilateral Aid Program at the end of 1985, therefore, limiting the New Zealand assistance to technical training to help the Philippines sustain its long-term high level manpower build-up.

¹Manager, Geoscientific Department

B.S. Tolentino

It is extremely difficult to quantify the degree of technology transfer received so far by the technical staff of PNOC-EDC. In 1983, Dr. Arturo P. Alcaraz, the acknowledged "Father of Philippine Geothermal Energy Exploration and Development" assessed the status of technology transfer in the Philippines in the following manner:

- The Philippines has been the recepient of a fair amount of technology transfer in the area of geothermal energy exploration and development. Filipinos are now largely capable in the 3 main technologies involved in a full scale geothermal energy production.
- 2. In the exploration phase which demands expertise in geology, geochemistry and geophysics, the extent of knowledge acquired by the Filipinos is placed at 90%, the remaining 10% represents the fact that technology is an evolutionary process and therefore its transfer can never be completed.
- For drilling management which involves largely the overseeing of programmed drilling operations, the Filipinos are rated as being 70% capable.
- For engineering services or the design and construction of steam collection and effluent disposal systems, the extent of technology transfer is rated at 80%.

TECHNOLOGY TRANSFER - A MUST

To speed up technology transfer in all areas of operation, PNOC-EDC management elected to put the consultants directly in the LINE, whether they are funded under the bilateral aid The Training Program in Geothermal Technology of Philippine National Oil Company's Energy Development Corporation

programs or working within a commercial engagement. This arrangement has relieved them from their typical non-commital stance as plain advisers. The Filipino staff, is usually headed by an understudy who is carefully selected to work closely on a ONE-ON-ONE relationship with the expatriate supervisor or manager until the management is convinced that the Filipino counterpart can already take over.

While it would seem that New Zealand has been PNOC-EDC's steady source of technology, this is not to say it did not avail of the known expertise of other countries. P.V. Malixi, PNOC Vice-President who was at the helm of the program piloting it to success from 1976 to the time of his retirement in early 1985, has always stressed that "technology is an evolutionary process and is therefore not the sole or exclusive expertise of any one organization".

Over the years, technology transfer to PNOC-EDC geoscientists, engineers and technicians has been attained through the following:

- Direct working experience with trained expatriates and Filipinos from PNOC and KRTA.
- 2. Exposure to various technology experts through scientific missions to the Philippines, or plain visits to the Philippines of experts from New Zealand, Iceland, Japan, Italy and the United States. They are literally "grabbed by the arm" when they happen to be around.

B.S. Tolentino

- 3. Attendance in conferences and seminars on geothermal energy technology, both domestic and foreign. The accidental participation of this author to the International Workshop on Training Needs in Geothermal Technology of Developing Countries held at Laugarvatn, Iceland in July 1978 opened a new and fresh area of training and linkage with experts in Iceland that tremendously helped PNOC-EDC during the early years when it has to crash its training program to develop the much needed skill in its technical staff in the earliest time possible. From 1979 to 1983, the UNU/Iceland Course successfully graduated 11 Filipinos adequately trained in the fields of borehole geology, geochemistry, geophysics and reservoir engineering.
- Availment of formal training on the science and engineering of geothermal technology from local and foreign venues, viz:
 - a) UNDP/NZ and RP-NZ Bilateral training program at the Geothermal Institute of Auckland University;
 - b) Short training assignments from 2 to 6 months with the Department of Scientific and Industrial Research, Ministry of Works and Development and the Electricity Department of New Zealand funded under the RP-NZ Bilateral Aid Program better known as the RP-NZ Geothermal Energy Cooperation Program (RP-NZ GECP);
 - c) UNU/Iceland-funded specialization courses at Orkustofnun, Reykjavik, Iceland;

The Training Program in Geothermal Technology of Philippine National Oil Company's Energy Development Corporation

- d) JICA-funded geothermal overview course at the Kyushu University for supervisors and potential managers;
- Post-graduate course in geothermics at Pisa, Italy; and
- f) UNDP-funded Geothermal Reservoir Assessment and Management Course currently being conducted in the Philippines. Forty Filipinos have been participating in the course which was rated to be equivalent to a masteral program. The course covers lectures and practicum that commenced in early 1982. Expected completion of the course is end of 1986.

What is also considered as a key element to the successful transfer of technology to the technical personnel of PNOC-EDC is the fact that the company has done fairly well in its recruitment program. Its management has even agreed to the extent of over-staffing the organization so that training can be sustained over the long term without jeopardizing the work program.

A SUCCESS STORY

When people talk of the success story of PNOC's geothermal exploration and development program, they speak primarily in terms of the absolute figures, viz:

1) the first 3 MW semi-commercial geothermal power plant in Tongonan, Leyte which was rendered operational B.S. Tolentino

within a span of 9 months from the time the discovery well was drilled in October 1975 to the hookup of the power station in early July 1977;

- the 225-MW installed capacity in Tongonan, Leyte and Palinpinon, Negros Oriental which represents about 25% of existing installed capacity in the country; and
- the high number of successful wells drilled todate nearly 90% success rate in a total of 150 wells.

To PNOC, however, success is also defined in terms of the infrastructures it had put up, the ancillary industries that had thrived because of its operations, the employment opportunities that its projects had generated, and the social improvements it has introduced in its project areas.

Another aspect of success directly associated with the geothermal program is the development of indigeneous technical capability and transfer of technology which has been an ongoing concern of PNOC since it ventured into the energy development field. PNOC now has a pool of geothermal operations experts, from geoscientific to reservoir engineering, thanks to the technical assistance of New Zealand, Iceland, Japan, Italy and the UNDP.

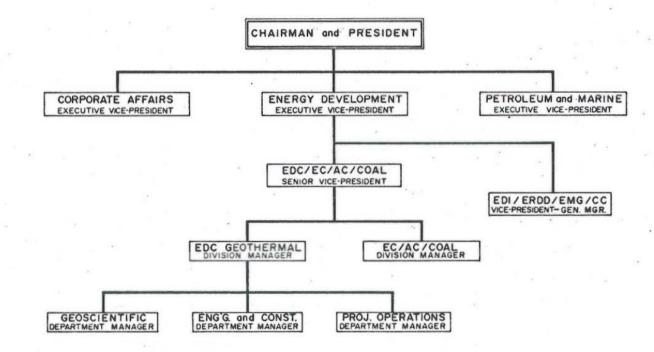
The Filipino people view the success of PNOC's training program in geothermal technology with high regard. Even a KRTA manager was heard expressing a sentiment of optimism about the success of the training program. He said, "It is now possible to foresee the time ahead when the present pupil takes up the role of the teacher in his own right." (1983, The Training Program in Geothermal Technology of Philippine National Oil Company's Energy Development Corporation

Inauguration of Tongonan I Geothermal Power Station).


CONCLUDING STATEMENT


Despite this success, PNOC still maintains its belief that its management would always benefit from consulting with international experts who could render independent second opinions on important issues affecting project management and operations. Geothermal operations, just like any other exploration venture, involves tremendous financial risks. The decision for a minimum exploration drilling program involving 3 wells, for example, is already a US\$5 million or more worth of a decision. PNOC would prefer to approach this kind of a decision from all possible viewpoints in order to lessen if not minimized the risks involved.

EDC GEOTHERMAL DIVISION WITHIN THE PNOC ORGANIZATION

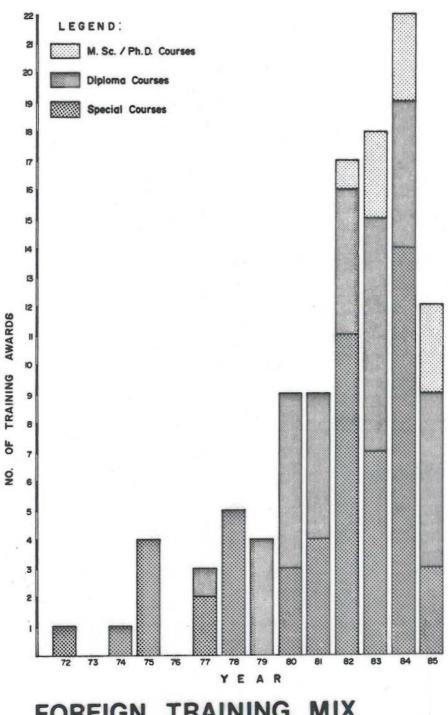


GEOTHERMAL DIVISION

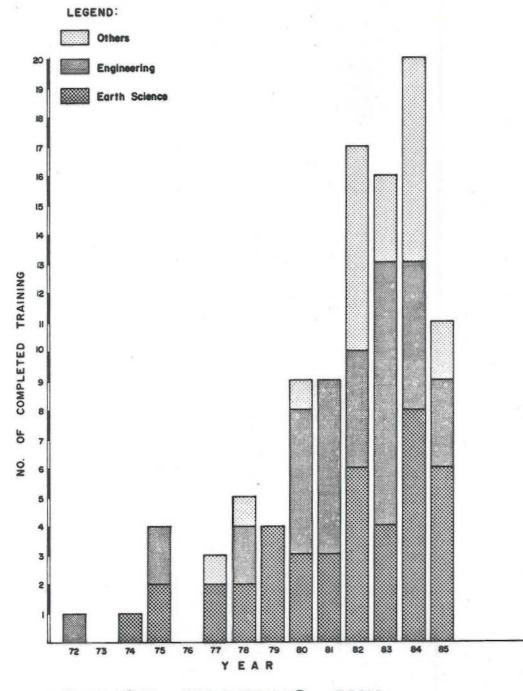




Foreign training courses availed of by EDC staff



FOREIGN TRAINING MIX Yearly total availed of by EDC staff



FOREIGN TRAINING MIX Yearly total availed of by EDC staff

PNOC ENERGY DEVELOPMENT CORPORATION Geothermal Division

SUMMARY OF FOREIGN TRAINING AS OF DECEMBER 1985 (per discipline)

| | | | NAME | SCHOOL/VENUE | PROGRAMME | DATE | PRESENT POSITION IN THE ORGANIZATION |
|-----|------------------------------------|--------------------------------------|-----------------------------|--|----------------|------|---|
| I. | Doctorate | | | | | | |
| | 1) Ph.D. in | Geochemistry | J.R. Ruaya (on-going) | Victoria University, New Zealand | RP-NZ GECP | 1986 | Geochemist, Exploration, Head Office |
| II. | Masterate | | | | | | |
| | 1) M.Sc. in | Geochemistry | J.R. Ruaya | Victoria University, New Zealand | RP-NZ GECP | 1984 | Geochemist, Exploration, Head Office |
| | 2) M.Sc. in | Petrology | H.P. Ferrer | Univ. of California, Riverside, USA | Fulbright-Hays | 1982 | Supervising Geologist, Explora- tion, Head Office |
| | 3) M.Sc. in | Petrology | A.G. Reyes | Univ. of Auckland, New Zealand | RP-NZ GECP | 1985 | Sr. Petrologist, Exploration, Head Office |
| | 4) M.Sc. in | Geophysics | C.P. Ignacio | Univ. of Auckland, New Zealand | RP-NZ GECP | 1985 | Geophysicist, Exploration, Head Office |
| | | of Engineering 7 Technology 3) | R.C.M. Malate | Asian Institute of Technology, Thailand | Shell Int'l | 1983 | Borehole Geophysicist, Explora- tion, Head Office |
| | 6) M.Sc. in Physics | Reservoir | R.M. Castillo (on-going) | Univ. of Auckland, New Zealand | RP-NZ GECP | 1986 | Reservoir Physicist, Exploration, Head Office |
| | | Geophysics cal Methods) | M.C. Vergara (on-going) | Victoria University, New Zealand | RP-NZ GECP | 1987 | Supervising Geophysicist, Explo- ration, Head Office |
| | 8) M.Sc. in Geology | Structural | L.F. Bayrante (on-going) | Univ. of Auckland, New Zealand | RP-NZ GECP | 1987 | Geologist, Exploration, Head Office |
| | 9) M.Sc. in Engineer: | Reservoir | J.M. Salera (on-going) | Univ. of Auckland, New Zealand | RP-NZ GECP | 1987 | Reservoir Engineer, Reservoir Engineering, LGP |

| | | | NAME | SCHOOL/VENUE | PROGRAMME | DATE | PRESENT POSITION IN THE ORGANIZATION |
|------|---------|-----------------------|--------------------|--|------------|------|---|
| 111. | Diploma | a Course | | | | | |
| | Á. Geo | oscientific | | | | | |
| | 1) | Geothermal Technology | R.C. Rodriguez | Univ. of Auckland, New Zealand | UNDP | 1980 | Geophysicist, Exploration, Head Office |
| | 2) | Geothermal Technology | V.C. Clemente | Univ. of Auckland, New Zealand | UNDP | 1981 | Supervising Geochemist, Explo- ration, Head Office |
| | 3) | Geothermal Technology | J.R. Ruaya | Univ. of Auckland | UNDP | 1982 | Geochemist, Exploration, Head Office |
| | 4) | Geothermal Technology | A.C. Licup, Jr. | Univ. of Auckland | UNDP | 1984 | Wellsite Geologist, Geoservices Head Office |
| | 5) | Geothermal Technology | B.C. Buñing | Univ. of Auckland | UNDP | 1985 | Borehole Geophysicist, Explora- tion, Head Office |
| | 6) | Geothermal Technology | M.C. Vergara | Univ. of Auckland | RP-NZ GECP | 1983 | Supervising Geophysicist, Exploration, Head Office |
| | 7) | Geothermal Technology | L.F. Bayrante | Univ. of Auckland | RP-NZ GECP | 1984 | Geologist, Exploration, Head Office |
| | 8) | Geothermal Technology | J.S. Seastres, Jr. | Univ. of Auckland | RP-NZ GECP | 1985 | Geochemist, Exploration Head Office |
| | 9) | Geothermal Technology | R.C. Gonzalez | Univ. of Auckland | RP-NZ GECP | 1985 | Wellsite Geologist, Geoservices, Head Office |
| | 10) | Borehole Geology | A.G. Reyes | United Nations Univ/ National Energy Autho. of Iceland | UNU | 1979 | Sr. Petrologist, Exploration, Head Office |
| | 11) | Geochemistry | A.S.J. Baltasar | UNU/National Energy Authority of Iceland | UNU | 1980 | Project Geochemist, Geoservices, BMGP |

- 52 -

| | | NAME | SCHOOL/VENUE | PROGRAMME | DATE | PRESENT POSITION IN THE ORGANIZATION |
|-------|-----------------------|-------------------------------|--|------------------------------|------|---|
| 12) | Geophysics | D.B. Layugan | UNU/National Energy Authority of Iceland | UNU | 1981 | Geophysicist, Exploration, Head Office |
| - 13) | Geochemistry | 0.T. Jordan | UNU/National Energy Authority of Iceland | UNU | 1982 | Acting Supervisor, Geoservices, SNGP |
| 14) | Geophysics | C.P. Ignacio | UNU/National Energy Authority of Iceland | UNU | 1982 | Geophysicist, Exploration, Head Office |
| 15) | Geothermics | E.S.D. Olympia | International School of Geothermics, Pisa, Italy | UNESCO/Italian Government | 1977 | Geotechnical Assistant, Geoser- vices, Head Office |
| 16) | Geothermics | L.B. Villaseñor | International School of Geothermics, Pisa, Italy | UNESCO/Italian Government | 1984 | Geochemist, Exploration, Head Office |
| 17) | Geothermal Technology | E.M. Arevalo (resigned) | Univ. of Auckland, New Zealand | UNDP | 1979 | Project Geologist, SNGP (Resigned, 1982) |
| 18) | Geothermal Technology | R.O. Obusan (resigned) | Univ. of Auckland, New Zealand | UNDP | 1979 | Project Geologist, BMGP (Resigned, 1983) |
| 19) | Geothermal Technology | M.M. de Leon (resigned) | Univ. of Auckland, New Zealand | UNDP | 1983 | Geoservices Supervisor, BMGP (Resigned, 1984) |
| 20) | Borehole Geology | N.G. Bagamasbad (resigned) | UNU/National Energy Authority of Iceland | UNU | 1979 | Geoservices Supervisor, SNGP (Resigned, 1985) |
| B. Pr | oduction & Geodata | | | | | |
| 1) | Geothermal Technology | W.N. Algopera | Univ, of Auckland | UNDP | 1980 | SGS Supervisor, Production, SNGP |
| 2) | Geothermal Technology | D.A. Maxino | Univ. of Auckland | UNDP | 1981 | Well Maintenance Supervisor, Production, SNGP |
| 3) | Geothermal Technology | A.D. Sarit | Univ. of Auckland | UNDP | 1981 | Reservoir Engineer, Reservoir Engineering, LGP |

| | | NAME | SCHOOL/VENUE | PROGRAMME | DATE | PRESENT POSITION IN THE ORGANIZATION |
|------|---|-----------------------------|---|------------|------|---|
| 4) | Geothermal Technology | E.C. Peromingan | Univ. of Auckland | UNDP | 1982 | Measurement Engineer, Production, LGP |
| 5) | Geothermal Technology | J.M. Salera | Univ. of Auckland | UNDP | 1983 | Reservoir Engineer, Reservoir Engineering, LGP |
| 6) | Geothermal Technology | N.O. Rodis | Univ. of Auckland | UNDP | 1984 | Reservoir Engineer, Reservoir Engineering, LGP |
| 7) | Geothermal Technology | A.E. Amistoso | Univ. of Auckland | RP-NZ GECP | 1983 | Reservoir Engineer, Reservoir Engineering, SNGP |
| 8) | Geothermal Technology | A.T. Torrejos | Univ. of Auckland | RP-NZ GECP | 1984 | Reservoir Engineer, Reservoir Engineering, SNGP |
| 9) | Geothermal Technology | F.X.M. Sta. Ana | Univ. of Auckland | RP-NZ GECP | 1985 | Reservoir Engineer, Reservoir Engineering, BMGP |
| 10) | Geothermal Technology | P.P. Gerona | Univ. of Auckland | RP-NZ GECP | 1985 | Reservoir Engineer, Reservoir Engineering, SNGP |
| 11) | Borehole Geophysics/ Reservoir Engineering | Z.F. Sarmiento | UNU/National Energy Authority of Iceland | UNU | 1980 | Supervising Reservoir Engineer, Reservoir Engineering, Head Off. |
| 12)- | Reservoir Engineering | D.C. Catigtig | UNU/National Energy Authority of Iceland | UNU | 1983 | Superintendent, Production, BMGP |
| 13) | Borehole Geophysics | M.C. Paete | UNU/National Energy Authority of Iceland | UNU | 1983 | Supervising Measurement Engineer, Production, LGP |
| 14) | Well Logging and Instrumentation | N.S. Maceda | UNU/National Energy Authority of Iceland | UNU | 1983 | Equipment Engineer, Production, Head Office |
| 15) | Reservoir Engineering | J.R. Regalado (resigned) | UNU/National Energy Authority of Iceland | UNU | 1981 | Coordinator, Geodata, Head Office |

- 54

| | | | | NAME | SCHOOL/VENUE | PROGRAMME | DATE | PRESENT POSITION IN THE ORGANIZATION |
|-----|------|-------|--|-----------------------------|--|-------------------------------|------|---|
| | 20.1 | 16) | Geothermal Technology | R.A. Camales | Univ. of Auckland | UNDP | 1980 | Reservoir Analyst, Geodata, Head -Office |
| | | 17) | Geothermal Technology | G.J. Batayola (resigned) | Univ. of Auckland | UNDP | 1983 | Reservoir Engineer (Resigned, 1985) |
| | с. | Dri | lling | | | | | |
| | | 1) | Geothermal Technology | G.G. Aznar | Univ. of Auckland | UNDP | 1980 | Drilling Superintendent, Drilling Department |
| | | 2) | Geothermal Technology | C.V. Parcon (resigned) | Univ. of Auckland | RP-NZ GECP | 1982 | Drilling Supervisor (Resigned, 1985) |
| | D. | Eng | ineering & Construction | | | | | |
| | | 1) | Geothermal Technology | F.G. Varias | Univ. of Auckland | UNDP | 1985 | Supervising Inst. Engineer, E & C, Head Office |
| IV. | Sp | ecial | Training/Courses | | | | | |
| | Α. | Geo | scientific | | | | | |
| | | 1) | Volcanology and Geothermal Exploration | 0.S. Española | DSIR-New Zealand | NZ-Geothermal Assistance | 1974 | Manager, Exploration, Head Office |
| | | 2) | Geothermal Geology and Petrology | J.B. Pornuevo | DSIR/NZGS New Zealand | NZ-Geothermal Assistance | 1978 | Sr. Geologist, Exploration, Head Office |
| | | 3) | Methods in Isotope Hydrology | S.E. Garcia | Inst. of Radiohydro- metry, Munich, West Germany | Carl Duisberg Gesellschaft | 1982 | Project Geochemist, Geoservices, Head Office |
| | | 4) | Petrological Laboratory Management & Techniques | E.L. Bueza | Federal Inst. of Geosciences and Natural Resources Hannover, West Germany | Carl Duisberg Gesellschaft | 1981 | Petrologist, Exploration, Head Office |

ហ ហ

| | | NAME | SCHOOL/VENUE | PROGRAMME | DATE | IN THE ORGANIZATION |
|-----|--|--------------------------|---|-----------------------------|------|---|
| 5) | Seismology and Earth- quake Monitoring | D.M. Rigor | International Inst. of Seismology and Earthquake Eng'g. Tsukuba, Japan | JICA | 1982 | Seismologist, Exploration, Head Office |
| 6) | Geothermal Energy Technology | 0.S. Española | Kyushu University Japan | JICA | 1983 | Manager, Exploration, Head Office |
| 7) | Geothermal Energy Technology | C.M. Recio | Kyushu University Japan | JICA | 1978 | Manager, Geoservices, Head Office |
| 8) | Radioactive (Nuclear) Tracing | A.S.J. Baltasar | DSIR-Inst. of Nuclear Sciences, New Zealand | RP-NZ GECP | 1984 | Project Geochemist, Geoservices, BMGP |
| 9) | Radioactive (Nuclear) Tracing | 0.T. Jordan | DSIR-Inst. of Nuclear Sciences, New Zealand | RP-NZ GECP | 1984 | Acting Supervisor, Geoservices, SNGP |
| 10) | Geochemical Laboratory Management and Techniques | W.L. Sunga | DSIR-New Zealand | RP-NZ GECP | 1984 | Sr. Chemist, Exploration, Head Office |
| 11) | Geochemical Laboratory Management and Techniques | R.P. Solis | DSIR-New Zealand | RP-NZ GECP | 1984 | Project Chemist, Geoservices, BMGP |
| 12) | Fluid Inclusion Geothermometry | M.C. Zaide | Univ. of Auckland | RP-NZ GECP | 1983 | Petrologist, Exploration, Head Office |
| 13) | Flowmeter Orientation Training | R.M. Castillo | DSIR-MWD New Zealand | RP-NZ GECP | 1982 | Reservoir Physicist, Exploration Head Office |
| 14) | Geothermal Energy Technology | C.C. Panem | Kyushu University Japan | JICA | 1975 | Geologist, Exploration, Head Off. |
| 15) | Geochemical Explo- ration Techniques | E.J. Galia (resigned) | DSIR-New Zealand | NZ Geothermal Assistance | 1977 | Geochemist, SNGP (Resigned, 1981) |
| 16) | Stable Isotope | V.C. Clemente,Jr. | DSIR | RP-NZ GECP | 1985 | Supervising Geochemist, Explo- ration, Head Office |
| | | | | | | |

PRESENT POSITION

т 56

T.

| | | | NAME | SCHOOL/VENUE | PROGRAMME | DATE | PRESENT POSITION IN THE ORGANIZATION |
|----|-----|--|--------------------------|---------------------|-----------------------------|------|--|
| В. | Ope | ject Management, rations, Production Geodata | | | | | |
| | 1) | Geothermal Field Management | A.S. Teves | MWD, New Zealand | NZ Geothermal Assistance | 1977 | Manager, Project Operations, SNGP |
| | 2) | Geothermal Field Management | E.B. Patanao | MWD, New Zealand | NZ Geothermal Assistance | 1978 | Manager, Project Operations, LGP |
| | 3) | Geothermal Field Management | L.M. Ote | MWD-DSIR-NZED | RP-NZ GECP | 1984 | Manager, Drilling Department |
| | 4) | Geothermal Field Management | 0.S. Abejo | MWD-DSIR-NZED | RP-NZ GECP | 1984 | Superintendent, Production, LGP |
| | 5) | Geothermal Field Management | F.A. Palafox | MWD-DSIR-NZED | RP-NZ GECP | 1983 | Manager, Project Operations, BMGP |
| | 6) | Geothermal Field Management | J.L. Achacoso | MWD-DSIR-NZED | RP-NZ GECP | 1983 | Superintendent, Field Support, LGP |
| | 7) | Geothermal Field Management | C.R. Catacutan | MWD-DSIR-NZED | RP-NZ GECP | 1982 | Engineering Assistant, Project Operations, SNGP |
| | 8) | Geothermal Field Management | A.S. Conui (resigned) | MWD-DSIR-NZED | RP-NZ GECP | 1982 | Superintendent, Field Support, LGP (Resigned, 1985) |
| | 9) | Well Testing and Measurement | O.S. Abejo | MWD | NZ Geothermal Assistance | 1972 | Superintendent, Production, LGP |
| | 10) | Well Testing and Measurement | R.P. Lagasca | MWD | NZ Geothermal Assistance | 1978 | Superintendent, Production, SNGP |
| | 11) | Maintenance, Instru- mentation and Control | V.T. Manuel | Masoneilan Company, | Supplier Trng. | 1981 | SGS Supervisor, Production, LGP |

1 сл i.

-

| | | | NAME | SCHOOL/VENUE | PROGRAMME | DATE | PRESENT POSITION IN THE ORGANIZATION |
|----|-----|---|------------------------------|----------------------------|-----------------------------|------|--|
| | 12) | Production Monitoring and Control | F.V. Chavez | MWD-DSIR-NZED | RP-NZ GECP | 1983 | Instrument Engineer, Production, LGP |
| | 13) | Production Monitoring and Control | A.V. Catacutan | MWD-DSIR-NZED | RP-NZ GECP | 1983 | Acting Supervisor, Measurements, SNGP |
| | 14) | Production Monitoring and Control | E.C. Lucero | MWD-DSIR-NZED | RP-NZ GECP | 1984 | Instrument Engineer, Production, SNGP |
| | 15) | Process Egnineering and Control | A.R. Amador | DSIR-MWD | RP-NZ GECP | 1984 | Process Engineer, Production, Head Office |
| | 16) | Process Engineering and Control | W.L. Ferrolino | DSIR-MWD | . RP-NZ GECP | 1984 | Supervising Inst. Engineer, Production, Head Office |
| | 17) | Geophysical Explora- ration Techniques | W.S. Loo | DSIR | NZ Geothermal Assistance | 1975 | Acting Coordinator, Geodata, Head Office |
| | 18) | Flowmeter Orientation Training | F.B. de Lara (resigned) | MWD-DSIR | RP-NZ GECP | 1982 | Measurement Engineer, Production BMGP |
| | 19) | Computer Database Management | J.M.O. Mercado (resigned) | MWD-DSIR | RP-NZ GECP | 1984 | Geologic Analyst, Geodata, Head Office (Resigned, 1985) |
| с. | Dri | illing | | | | | |
| | 1) | Cementing Operations | I.J. Tumanda | CPC-Taiwan | CPC | 1980 | Drilling Engineer |
| | 2) | Pipe Inspection | N.M. Bulandres | Vetco-Singapore | VETCO | 1981 | Sr. Drilling Engineer |
| | 3) | Geothermal Energy Technology | F.E. Mendita | Kyushu University Japan | JICA | 1978 | Drilling Superintendent, Drilling Department |
| | 4) | Cementing Operations | A.L. Pioquinto (resigned) | CPC-Taiwan | CPC | 1980 | Cementing Engineer (Resigned, 1985) |
| | 5) | Pipe Inspection | R.A. DyBuco (resigned) | Vetco-Singapore | VETCO | 1981 | Drilling Engineer (Resigned, 1985) |

- 58

I.

8

| | | | NAME | SCHOOL/VENUE | PROGRAMME | DATE | PRESENT POSITION IN THE ORGANIZATION |
|----|-----|---|----------------------------|--|-----------------------------|------|---|
| | 6) | Geothermal Energy Technology | J.G. Galao (resigned) | Kyushu University Japan | JICA | 1982 | Drilling Coordinator, Drilling Dept., Head Office (Resigned, 1985) |
| | 7) | Geothermal Drilling Operations | J.G. Galao (resigned) | MWD-New Zealand | NZ Geothermal Assistance | 1975 | Drilling Coordinator, Drilling Dept., Head Office (Resigned, 1985) |
| D. | Eng | ineering & Construction | | | | | |
| | 1) | Corrosion Engineering | C.M. Ilao | MWD-DSIR | RP-NZ GECP | 1982 | Quality Assurance Engineer, E & C, Head Office |
| | 2) | Geothermal Energy Technology | A.F. Vitente | Kyushu University Japan | JICA | 1975 | Engineering Assistant, E & C, Head Office |
| Ε. | | vironmental Management partment | | | | | |
| | 1) | Study Tour of Energy Projects on Environ- mental Procedures | P.E. Legaspi (resigned) | MWD-NZED-DSIR NZFS-WVA | RP-NZ GECP | 1982 | Environmental Planning Supervisor (Resigned, 1985) |
| | 2) | Study Tour of Energy Projects on Environ- mental Procedures | E.R. Collantes | MWD-NZED-DSIR NZFS-WVA | RP-NZ GECP | 1982 | Environmental Chemist, Environ- mental Management Department |
| | 3) | Study Tour of Energy Projects on Environ- mental Procedures | A.R. Villamarzo | MWD-NZED-DSIR NZFS-WVA | RP-NZ GECP | 1982 | Ecologist, Environmental Management |
| | 4) | Watershed Management | A.C. de Jesus | MWD-DSIR-NZFS- WVA | RP-NZ GECP | 1983 | Supervisor, Watershed Management Environmental Management Dept. |
| | 5) | Environmental Impact Assessment: Methods for Marine Environment | J.R.D. Garcia | Marine Research Center, ENEA, La Spezia, Italy | ASEAN-EEC | 1984 | Limnologist, Environmental Mgt. Department |

1 (7

9

59 -

| | 12 | | | | | 10 |
|----|--|-----------------|---|---------------------|------|---|
| | | NAME | SCHOOL/VENUE | PROGRAMME | DATE | PRESENT POSITION IN THE ORGANIZATION |
| 6 |) Techniques on Chemi- cal/Biological Degra- dation and Analysis of Oil and Oil Products | E.R. Collantes | Dunnstaffnage Marine Laboratory, Oban, Argyll, Scotland | ASEAN-EEC | 1984 | Environmental Chemist, Environmen- tal Management Department |
| 7 |) Studies on Environ- mental Dimensions of Energy Policies (Biomass Energy) | D.C. Babor | East-West Center Honolulu, Hawaii USA | East-West Center | 1980 | Chemical Engineer, Environmental Management Department |
| 8 |) Techniques and Proce- dures in Environ- mental Impact Assess- | D.C. Babor | Inst. of Offshore Engineering Heriot-Watt University | ASEAN-EEC | 1984 | Chemical Engineer, Environmental Management Department |
| | ment with the UK North Sea Oil and Gas Industry as Case Example | | Edinburgh, Scotland | | | |
| 9 |) Improved Methods for Conducting Toxicity Testing and Bioassay Extraction in the Determination of Trace Metals and Toxic Elements in Environ- mental Samples | D.C. Abalos | Geochemical Environ- mental Laboratory, ENEA, Rome, Italy | ASEAN-EEC | 1985 | Lab Analyst, Environmental Mgt. Department |
| 10 | Methods for Screening Terrestial Organisms as Biological Monitors for Oil, Geothermal and Coal Pollutants | A.R. Villamarzo | ENEL Laboratories, Rome, Italy | ASEAN-EEC | 1984 | Ecologist, Environmental Mgt. Department |
| 11 |) Study Tour of Energy Projects on Environ- mental Procedures | M.C. Berbano | MWD-NZED-DSIR NZFS-WVD | RP-NZ GECP | 1985 | Mana ger, Environmental Mgt. Department |

- 60 -

.

NON-ELECTRICAL APPLICATIONS OF GEOTHERMAL ENERGY: OPENING A NEW FRONTIER IN GEOTHERMAL ENERGY UTILIZATION IN THE PHILIPPINES

Bernardo S. Tolentino, Arturo P. Alcaraz & Domingo R. Mendoza PNOC-Energy Development Corporation

INTRODUCTION

The history of geothermal exploration in the Philippines dates back to the early 60's when the Commission on Volcanology (COMVOL), now Philippine Institute of Volcanology and Seismology (PHIVOLCS), commenced a small-scale geoscientific investigation of the Tiwi hot springs located at the southern apron of a Quaternary volcanic center known as Mt. Malinao. The place is called Naglabong where large chloride springs and extensive sinter deposits are found.

Several shallow thermal gradient holes were drilled inside a defined resistivity anomaly mapped using the Wenner array. One of these holes delivered steam and hot water to which a small steam turbine-generator borrowed from a technical school in Manila was hooked-up. In April 12, 1967, the simple set-up installed by COMVOL generated enough power to light some electric bulbs in the pilot station, heralding the modest beginnings of what will be a major technical achievement of the Filipino people 10 years later. In 1969, COMVOL inaugurated a 2.5-kw test facility in Barrio Cale of Tiwi, using a grant from the National Science Development Board, now the National Science and Technology Authority (NSTA). The years that followed saw the successful operation of the pilot power station and the implementation of small research activities on possible nonelectrical uses of geothermal energy. The priorities of the limited research work was focused on salt-making and grain drying. In 1974, a full-scale test facility for manufacturing salt from sea water using geothermal energy from the same well supplying the 2.5-kw power generating unit was installed jointly by COMVOL, NSDB and the Philippine Navy who fabricated all the needed hardwares. The plant continued to produce good quality salt until 1979 when commercial geothermal power generation in Tiwi begun. In the year that followed, 220 MWe capacity was in full operation in Tiwi. This massive development had greatly dessipated the research effort of COMVOL, until recently when PNOC-Energy Development Corporation (PNOC-EDC) extended the exploration of the Bacon-Manito geothermal field to include the lowland areas (Fig. 1) at the town of Manito for possible industrial estate development. Three wells, drilled to an average depth of 1000 meters confirmed a moderate enthalpy resource in the Maniko lowland with downhole temperatures from 200°-220°C (Fig. 2). This resource was modelled as an outflow from the upwelling region beneath the thickly-forested highlands 10 km to the south of the town of Manito.

The Manito lowland, which PNOC-EDC plans to develop into a geothermal-based industrial estate will be the subject of a UNDP-Assisted study aimed at establishing the feasibility of utilizing geothermal energy for direct agro-industrial applications within the context of the prevailing and future socio-economic environment in the provinces of Albay and Sorsogon (Fig. 3).

THE PROJECT

The idea of developing an industrial estate based on industries that can utilize geothermal energy directly without first converting it to electrical energy was crystallized by A.P. Alcaraz sometime in 1983 when exploration data from the Bacon-Manito field showed a potential area of medium grade geothermal resource underneath the rolling terrain of the Manito lowland. His recommendations became the take-off point for a number of studies that provided the bases for an application for a UNDP grant directed toward establishing the feasibility of using geothermal energy for non-electrical applications in the Philippines. Project PHI/85/003, entitled "Development of Geothermal Energy for Power and Non-electrical Uses" has been scheduled to commence in March 1986. The other on-going UNDP-Assisted project is the training course on Geothermal Reservoir Assessment and Management which started in 1982. Said project will be completed by the end of 1986.

Project PHI/85/003 aims to assist the Government of the Philippines through PNOC-EDC attain self-sufficiency in energy through the development of geothermal resources both for power generation and non-electrical/industrial application. More specifically, its immediate objectives intends to create sufficient capability among participating Filipino scientists and engineers in the following areas of geothermal energy development:

- Application of geothermal fluid which is not suitable for power generation to agro-industrial processing and other non-electrical applications;
- (2) Abatement of hydrogen sulfide and other non-condensible gases and disposal of geothermal wastewater;
- (3) Alternative means of generating power given different characteristics and conditions of available geothermal fluids; and

(4) Geothermal project engineering using computer aided design (CAD) systems.

The development of technical capability on non-electrical applications has come in the heels of a massive geothermal power development program which helped brought down the country's dependence on foreign crude to about 50% at the end of 1985. Now that the pace of geothermal activities in the Philippines has considerably slowed down, the Government feels it is now ready to explore the possibilities of using medium grade geothermal resource for agro-industrial uses to improve employment and production in the countryside.

The development of the proposed 110-MWe BacMan I geothermal power plant in the Bicol Region has provided the Government with the opportunity to investigate the technical and economic feasibility of using geothermal resources not suitable for power generation for pilot agro-industrial application in the Manito lowlands. There are presently three (3) exploration wells in the area two (2) of which can deliver the geothermal fluids for a pilot facility utilizing the local agricultural produce as inputs from the surrounding farms near Albay Gulf (Fig. 3). The study will undertake technological and economic feasibility analyses including pricing studies for the use of geothermal fluids, testing the merits of various types of heat exchangers, financial analysis and other related pre-investment investigations.

The project contains a training component which will allow the key staff of the Geothermal Division of PNOC-EDC who are participating in the program to visit appropriate plants and installations in the United States, Europe and other countries to gain first-hand exposure and collect ample data and reference materials on the following (Table 2):

- (a) Successful applications and the state-of-the-art of design and engineering practices on the use of geothermal fluids for direct agro-industrial processes;
- (b) Operational concepts on various abatement methods employed in geothermal installations abroad;
- (c) Design and operational aspects of various methods of geothermal wastewater disposal;
- (d) Performance of alternative methods of upgrading megawatt output of generating units; and
- (e) Applicability and capabilities of commercially available CAD softwares as actually used in existing plants.

THE PROJECT MANNING COMPLEMENT

The implementing agency of the Philippine Government, the Geothermal Division of PNOC-EDC, will start the project in the following manner:

- (a) One part time National Project Director (NPD) who will spend a total of 11 man-months intermittently during the execution of the program. The NPD must have a thorough knowledge of the design aspect and operation of geothermal power plants.
- (b) One Project Officer to serve for 14 man-months. He must have a solid background in project analysis

particularly for agro-industrial plants and a familiarity with geothermal engineering.

- (c) Two analysts with experience in engineering economics, finance and marketing aspects of projects. Their total time for the project is 14 man-months.
- (d) One full time geothermal process engineer for a period of 24 man-months to work on process design activities for agro-industrial projects.
- (e) Four geothermal design engineers for a period of 8 months each, deployed as follows:
 - two process/mechanical engineers well versed in geothermal piping and equipment design
 - one civil/structural engineer experienced in geothermal design and construction implementation
 - one instrument engineer proficient in control equipment and instrumentation design and operation.
- (f) One geothermal production engineer who will support the team headed by the NPD. He will be involved for a period of 8 months.
- (g) Two staff engineers with experience in mechanical and civil engineering on geothermal projects for a total input of 48 man-months.
- (h) A geochemist for a period of 8 man-months.

- (i) An agronomist for a duration of 8 man-months.
- (j) A biologist for a period of 8 man-months.
- (k) Three administrative staff composed of 2 clerks and one messenger/driver for a total period of 80 manmonths.

The staffing to be provided by UNDP:

- (a) A Chief Technical Adviser for initially 12 man-months from start of the project. His total involvement will span a period of 18 months. The CTA must possess an overall knowledge of geothermal engineering applications for power generation but his main expertise must be in the non-electrical applications of geothermal energy, with experience in project analysis, materials selection for heat exchangers and the implementation of nonelectrical applications program. The CTA must also have previous experience in organizing and conducting technical training seminars and workshops.
- (b) A consultant in the field of gas abatement methods for 3 man-months.
- (c) A consultant well versed in the design and evaluation of geothermal wastewater disposal; for 3 man-months.
- (d) A consultant in the field of different power generating processes, design and material specifications of turbines and other rotating equipment; for 3 man-months.

(e) An economist, locally-hired, for 4 man-months intermittently.

Table 1 summarizes the inputs of the Philippine government in the implementation of the project. The tentative work plan is shown in Table 2.

OTHER COOPERATING ORGANIZATIONS

Several local resource organizations have been identified to insure the successful implementation of the project (Fig. 4):

- (1) Ministry of Agriculture This office will provide data on land and marine products and seasonal and non-seasonal programming. Statistics on the density of yield per area, schedules of harvest and conditions of crops and other related information will come from the Ministry of Natural Resources, National Food Authority and the University of the Philippines at Los Baños laboratory.
- (2) Ministry of Trade and Industries This office will furnish data on industrial development programme.
- (3) Regional Government Agencies This will facilitate availability of information on industrial development in the municipal/provincial level including those from the private sectors.

PROJECT OUTLOOK

The planners of this project forsee considerable gains for the local geothermal industry in the future especially because the success of the project will open a new frontier on the utilization of geothermal energy in the country which can eventually lead to the diversification of the commercial usage of the known geothermal resources in the Philippines. At present, the application of geothermal energy in the country has focused singly on the production of electricity. The most foreseeable gain would be in the development of agriculture-based industries in the countryside which could result to a wider dispersion of industry and employment and finally the upliftment of rural livelihood and economy.

Medium grade geothermal resource areas abound over the entire length of the Philippine Archipelago. Most of them are located in areas that are easily accessible by sea and land transportation (Fig. 5). These areas are known outflow regions of high grade geothermal fields like Tiwi and Manito in the province of Albay, Dauin in Negros Oriental and Biliran in Leyte. Others are by itself low to medium grade resources found in Mabini, Batangas; Montelago, Mindoro Oriental and Mainit, Surigao. Those areas in the long-ranged program for possible non-electrical use in addition to their potential as possible source of power are Mt. Pinatubo, Zambales; Mt. Labo, Camarines Norte; Irosin-Bulusan, Sorsogon; Anahawan, Leyte; Mambucal (Mt. Canlaon), Negros Occidental; Balingasag, Misamis Occidental; Marinduque and Palawan.

The Philippines, with its vast geothermal energy resource potential, can also become a leading country in the non-electrical utilization of geothermal energy as it is in power generation. There is so much natural resources in the islands where geothermal energy can be applied in many ways (Table 3). As a developing country still largely dependent on imported energy, the Philippines is expected to profit well in applying geothermal energy for direct use. PNOC-EDC anticipates this will be a major thrust in the country's utilization of geothermal energy in the near future.

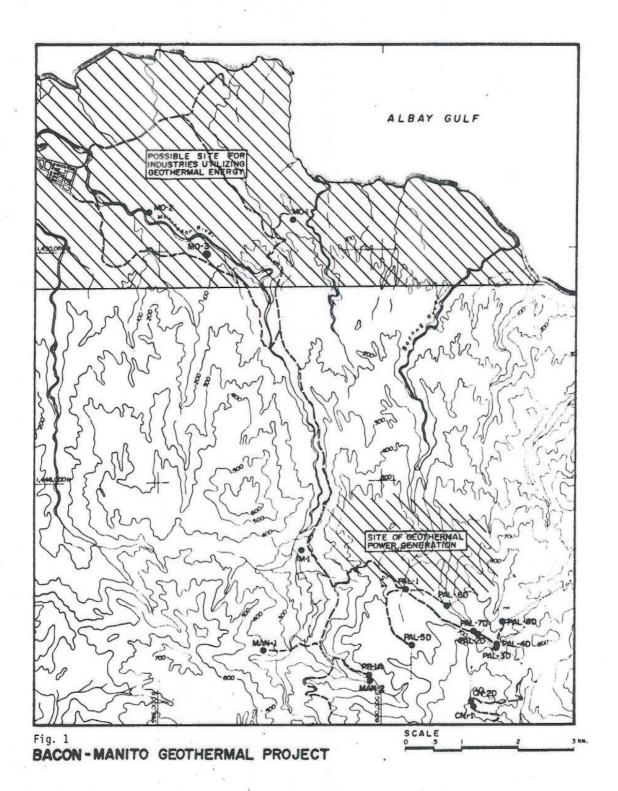
REFERENCES

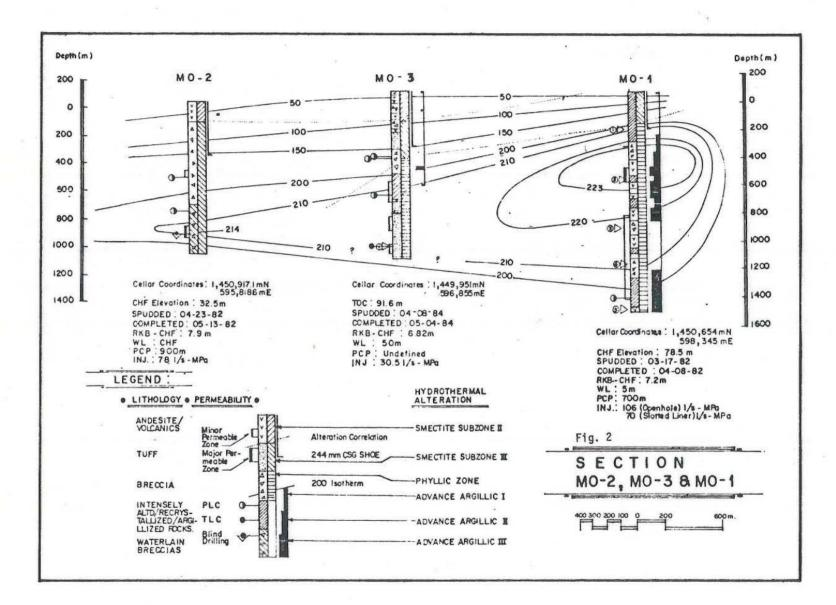
- Alcaraz, Arturo P., 1984 Potential of Non-Electrical or Direct Usages of Geothermal Energy in the Philippines (unpublished paper)
- Alcaraz, Arturo P., 1979 A Proposal on the Establishment of an Industrial Estate Centered Around the Manito (Albay) Geothermal Area, PNOC-EDC Internal Report
- Commission on Volcanology, 1973 The Geothermal Salt-Making Research Plant (A Joint Research Project of the Naval Shore Establishment, Philippine Navy, Commission on Volcanology and National Science Development Board)
- Lindal, Baldur, 1973 Industrial and Other Applications of Geothermal Energy, Geothermal Energy: Review of Research and Development, UNESCO, Paris
- Urbino, Ma. Elena G., 1985 A Study on the Suitability for Non-Electrical Uses of the Low Enthalpy Fluids Discharged by Wells Drilled at Manito Lowlands, Albay and Okoy Valley, Negros Oriental, Internal Report

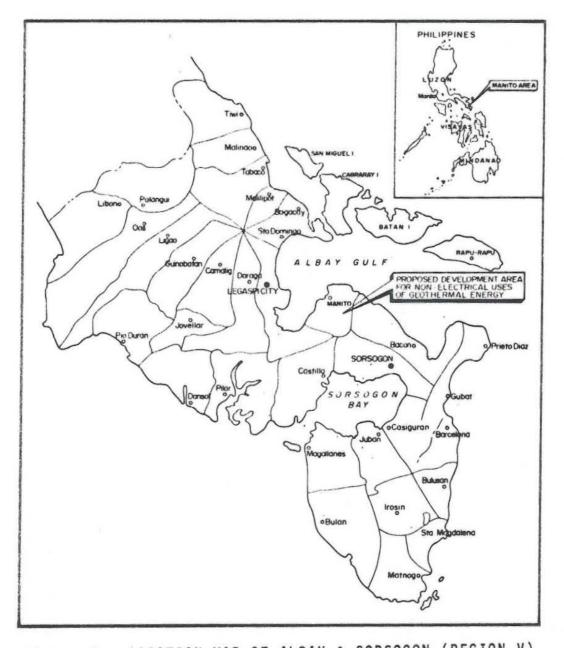
PNOC-EDC, 1985 - Project Proposal for the Development of Geothermal Energy for Power and Non-Electrical Uses, Internal Report

PNOC-EDC, 1984 - Recommendation for the Siting of Two Farther Exploratory Wells in the Manito Lowlands, Internal Report jointly prepared by PNOC-EDC and KRTA, Ltd.

BST 3.9.86







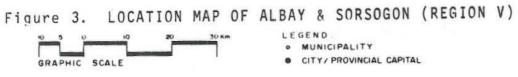


Table 1. GOVERNMENT INPUTS

| INPUTS . | | | DURA | TION | (M/M) | DEPARTMENT | EARLIEST | | |
|----------|-----|-------------------------------------|------|-------|-----------|-----------------------|---------------------------------------|--|--|
| INPUTS , | | 86 87 | | 88 | CONCERNED | DATE REQUIRED | | | |
| 1. | Pro | ject Personnel | | | | | | | |
| | a) | National Project Director (1)* | 5 | 4 | 2 | · E&C | Jan. 1986 | | |
| | b) | Project Officer (1) | 7 | 5 | 2 | E&C | Mar. 1986 | | |
| | c) | Analysts (2) | 7 | .3 | 3 | Planning | Mar. 1986 | | |
| | d) | Geothermal Process Engineer (1) | 12 | 12 | | E&C | Jan. 1986 | | |
| | e) | Geothermal Design Engineers' (4) | 32 | | | E&C | Mar. 1986 | | |
| | f) | Geothermal Prod'n. Engineer (1) | 8 | | | Proj. Opns. | Mar. 1986 | | |
| | g) | Staff Engineers (2) | 24 | 24 | | E & C | Jan. 1986 | | |
| | h) | Agronomist (1) | 4 | 4 | | Environmental | Mar. 1986 | | |
| | i) | Biologist (1) | 4 | 4 | | Environmental | Mar. 1986 | | |
| | j). | Administrative Support (H/Q) | 36 | 36 | 8 | E & C/OSD | Upon arrival of CTA | | |
| | k) | Field Support (Sites) | 24 | 24 | 6 | E & C/ Proj. Opns. | Jan. 1986 | | |
| • | Non | -Expendable Equipment | İ | | | | | | |
| | a) | Manila Service Vehicle | 12 | 12 | 4 | OSD | Upon arrival of CTA (Feb. 1986) | | |
| | b) | Site Facilities | As | Requi | ired | E & C/ Proj. Opns. | - do - | | |
| | c) | Communication | As | Requi | red | OSD | Jan. 1986 | | |

*(1) - Denotes the number of input required for the project. In this case, only one National Project Director is needed.

Table 2. PROJECT SCHEDULE

| ACTIVITY | | | | | 191 | | | | | 1 | | | | 19 | | | | | | | | 98 | | |
|--|---|------|-----|-----|-----|-----|---|------|----|-----|------|-----|-----|----|---|-----|-----|------|----|------|----|----|---|---|
| ACTIVITI | F | M | AI | M J | JJ | A | S | 0 | N | D | JI | FN | A | M | J | J | AS | 0 | N | D | JF | M | A | Μ |
| 1. TRAINING | 2 | | | | | Γ | | | | 2 | | | Τ | | | | N | | | | T | | | |
| a. Attendance in workshop, symposia, seminars and other conferences related to Geothermal Power Engineering and other topics in line with local Energy Resource development. | | | P1 | | | | | | | GRO | UF | 5 | | | | | | JP-7 | | | | | | |
| b. Plant visits and study tours to existing agroindustrial processing plants utilizing geothermal heat including attendance in workshops and seminars. | G | 3 | P-1 | | 2 | | | | 1 | 2 | -5 | | | | | - E | OUP | -7 | | | | | | |
| Acquisition of data in the operational concept of abatement methods. d. Operational and design concept of effluent | | | | GF | ROU | -2 | | | | | | | | | | | | | | | | | | |
| disposal system. | | | | G | ROL | P-2 | 2 | | | | | | | | | | | | | | | | | |
| Identification of applicable CAD system. f. Familiarization on the features of purchased CADS. | | | | | | GF | | | UP | 4 | 2 | | | | | | | | | | | | | |
| g. Operational and design technology of alternative generating units. | | | | | | | | | | | RO | UP- | 6 | | | | | | | | | | | |
| NON-POWER USE OF GEOTHERMAL ENERGY Evaluation, assessment and review of the physical features of Manito, existing socio-economic conditions. Transport facilities of the area and developmental impact of the people. Assessment of geothermal fluid for direct process use and identification of processing industries. Formulation of preventive techniques against | | | - | | - | | | | | | | | | _ | | | | | | | | | | |
| expected technical problems, | | | | | | | | | | h | + | + | 1 | Π | | | | | | | Ì | | | 1 |
| 3. H2 S ABATEMENT AND ELIMINATION OF OTHER CONDENSIBLE GASES | | + | + | + | Þ | | Ì | | | | | | | | | | | | | | | | | |
| a. Investigation of existing PNOC-EDC Installations. b. Fluid chemistry analysis. | | - | | | ľ | | | | | | ľ | | | | | | | | | | | | | |
| c. Identification of solution to potential problems. | | 1 | - | + | + | | | | | | | | | | | | | | | | | | | |
| GEOTHERMAL WASTE WATER DISPOSAL \$YSTEM Identification of schemes and determination of adoptable method of effluent disposal b. Analysis and recommendation. | | | | | - | | | (e). | | | | | | | | | | | | | | | | |
| COMPUTER AIDED DESIGN SYSTEM a. Analysis and recommendation of commercially available CAD system. b. Procurement of softwares. | | | | | | | - | | | | | | | | | | | | | | | | | |
| ALTERNATIVE POWER GENERATING SYSTEM Assessment of Bacman well pads. Design of suitable rotary separator turbine and downhole turbines or other alternative system. Equipment specification of recommended units. | | | | | | | | C | - | - | - | | | | | | | | | | | | | |
| FRAMEWORK FOR AGROINDUSTRIAL DEVELOPMENT Assessment of agricultural and marine production capabilities and products marketing. Evaluation of operating scheme and options for pricing of progress heat. Determination of incentives, financial/economic feasibilities project engineering and implementation. | | | | | | | | | | | | | | | | | | | | | - | | | |
| 8. PROJECT PARTICIPATION OF LOCAL STAFF UNDER THE GOVERNMENT INPUT | Ħ | - | + | + | + | - | - | | | + | + | + | + | | - | + | + | + | - | + | + | + | - | = |
| 9. KEY PROJECT PERSONNEL | | | | | | | | | | | | | | | | | | | | | | 1 | | |
| a. CTA b. International consultant c. Local consultant d. ND e. PO | | 11-0 | 02 | | 11 | -03 | | | | = | 11-0 | | 17. | 01 | - | | | | | 17-0 | Я | | | |
| 10. REPORTS, RECOMMENDATIONS & DOCUMENTATION | | | | F | F | | | | | | F | | T | | | | | | f | T | | T | | |
| a. Reports derived from workshops, seminars, symposia, etc. | | | | | | | | | | | • | | | | | | | | | | | | | |
| b. Abatement method and preventive measures. c. Reports on comparative abatement methods. | | | | | | | | | | | | | | | | | | | | | | | | |
| d. Reports on comparative waste water disposal system. e. Preliminary study and guidelines for agroindustry. f. Report on the features of CADS available. g. Designs and specifications of alternative | | • | | | | | | | | | • | | | | | | | | | | | | | |
| generating system. h. Report on the capabilities purchased CAD. i. Design and specification of effluent disposal | | | | | | | | | • | | | | | | | | | | | | | | | |
| j. Master plan for agroindustrial development project. | | | | | | | | | | | | | | | | | • | | | | | | | |
| 11. TRIPARTITE REVIEWS (R) | | | | | | | | | | | | R | | | | (4 | 5 N | R | SS | ARY | 11 | | | |

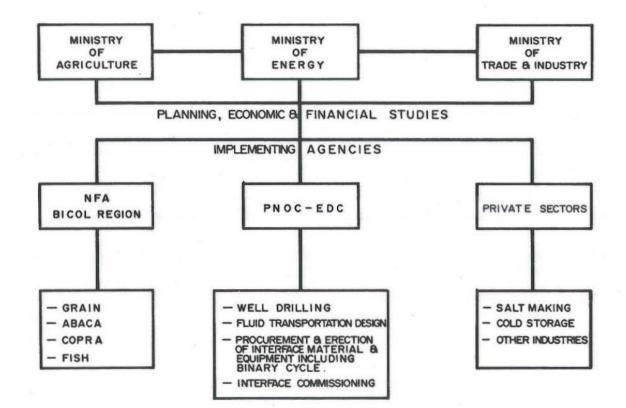


Figure 4 ORGANIZATION & MANAGEMENT SET-UP

Tolentino and Builing

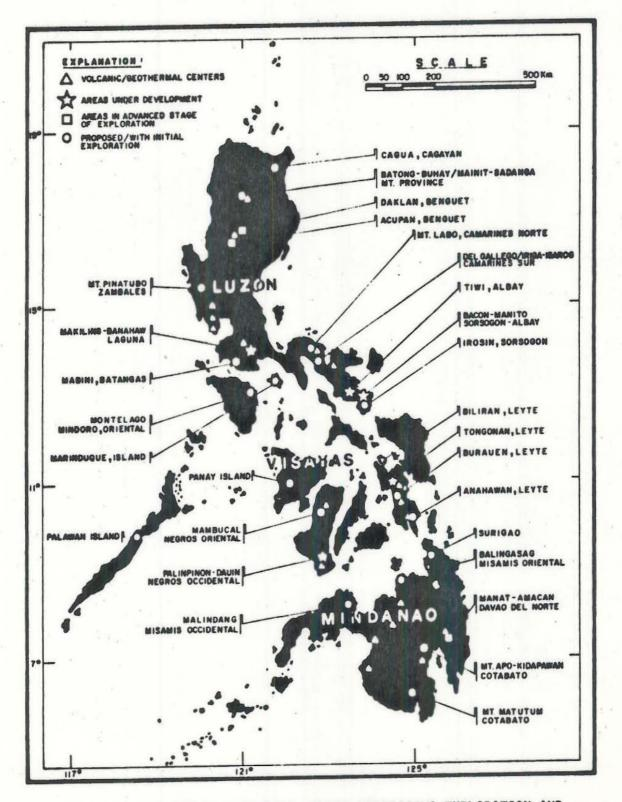


Fig. 5 - PHILIPPINE GEOTHERMAL AREAS UNDERGOING EXPLORATION AND DEVELOPMENT

- 78 -

POSSIBLE NON-ELECTRICAL USES OF GEOTHERMAL RESOURCES IN THE PHILIPPINES

(AFTER A.P. ALCARAZ, 1984)

INDUSTRIAL APPLICATIONS

- 1. WOOD AND PAPER INDUSTRY
 - A. PULP AND PAPER
 - B. VENEER FACTORY C. TIMBER DRYING
- 2. CHEMICALS
 - Α. SALT PLANT

 - B. SODA ASH C. CAUSTIC SODA (BY-PRODUCT: CHLO D. ALCOHOL (BY-PRODUCT: ETHYLENE) CAUSTIC SODA (BY-PRODUCT: CHLORINE)

CHLORINE + ETHYLENE WILL PRODUCE VCM (VINYL-CHLORINE-MONOMER) WHICH CAN BE TURNED INTO PVC (POLY-VINYL-CHLORIDE)

- E. DRY ICE F. BORIC ACID
- G. CALCIUM AND POTASSIUM CHLORIDES
- 3. BEER BREWERY AND DISTILLATION INDUSTRIES
- CONFECTIONARY INDUSTRY

AGRICULTURAL APPLICATIONS

- 1: DRYING PURPOSES (GRAINS, COPRA, SEAWEEDS, ETC.)
 - FOOD PROCESSING -

 - A. CANNING INDUSTRY B. CONVERSION OF ORGANIC WASTE TO PROTEIN C. LEAF-PROTEIN EXTRACTION
- AQUACULTURE
 - A. ALLIGATOR CROCODILE BREEDING B. EEL BREEDING

TABLE 3

MANITO LOWLAND RESOURCE SUMMARY OF FINDINGS/OBSERVATIONS

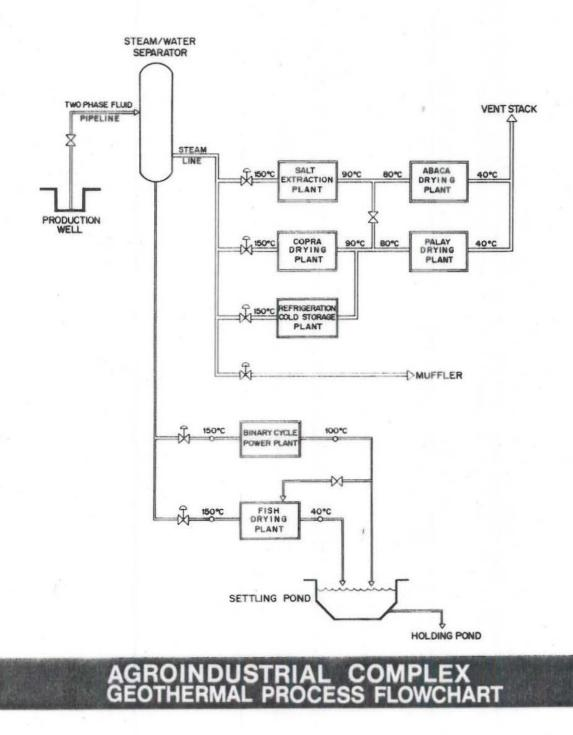
- Geophysical, geochemical and geological evidence is consistent with the Manito Lowlands resource being an outflow from a large, hotter geothermal resource to the southeast.
- 2. Geothermal fluids similar to those in MO-1 and MO-2 probably underlie much of the Manito Lowlands (Fig. 1).
- Investigation drilling in the Manito Lowlands has shown that temperatures of 200-220°C can be expected at depths of 600-1200 m (Fig. 2).
- 4. The two wells drilled both sustain discharge, have an enthalpy of 800-900 kJ/kg and a mass flow of 30-60 kg/s. This is adequate for direct use in many industrial processes.
- 5. Calciting is likely to be a problem if MO-2 is typical of wells in this area, and if wells are discharged at a low wellhead pressure.
- 6. Silica deposition from separated fluids from wells like MO-2 is not considered to be a problem above about 90°C because reservoir temperatures, and concentrations of silica are lower than in the more usually encountered high grade type of geothermal resource.
- 7. MO-1 discharges fluid which is too acidic to be exploited with conventional geothermal engineering. The acid zone may, however, be restricted to certain geological structures and may not influence most of the resource.

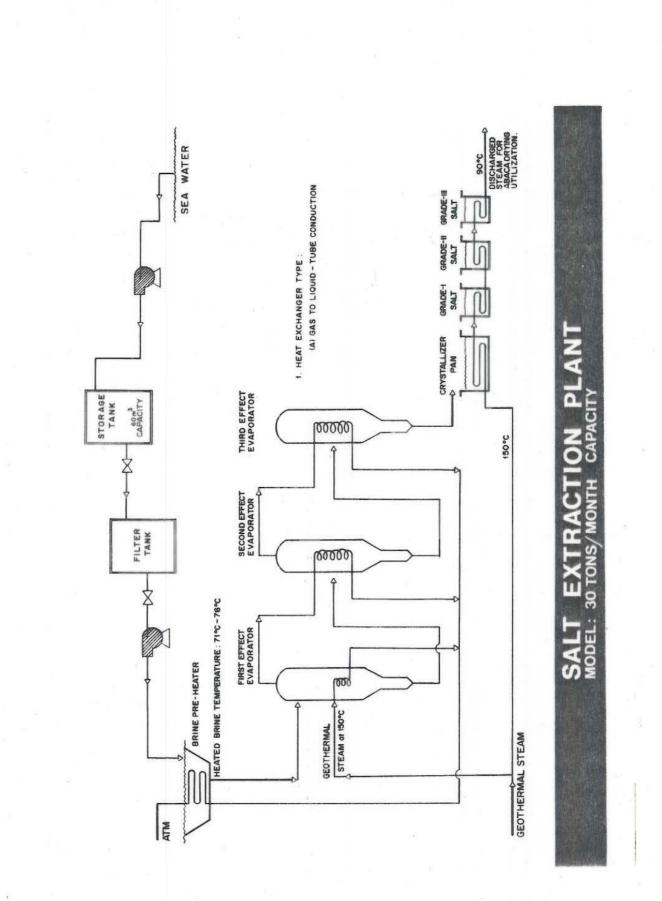
- 8. Delineation of the acid zone, or, more strictly, proving a substantial portion of the resource to have neutral-fluids, will be a major objective of future investigation. Acid conditions in MO-1 have produced a distinctive hydrothermal alteration mineral assemblage which can be easily recognized.
- 9. The acid nature of fluid produced from MO-1 does not prevent drilling other wells in this area and using them for possible reinjection.
- 10. Seawater incursion into wells in this area which is close to the coast remains a remote possibility, but has not yet been confirmed.
- 11. Any resource estimation should include heat-exchanger options as well as flashed-steam exploitation.
- 12. Provided that sufficient economic incentive exists for direct use of the geothermal resource, initial indications are that it is worth continuing to investigate the Manito Lowlands area for large-scale industrial development.

WELL DATA AND INTERPRETATIONS OF THE MANITO LOWLAND WELLS

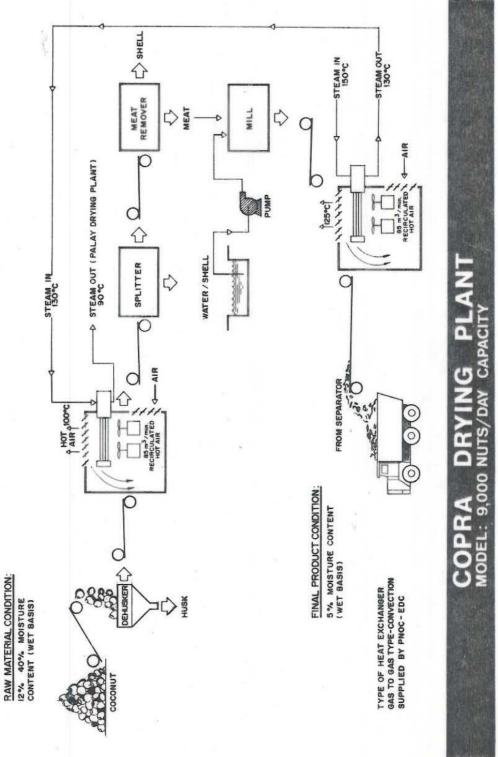
| | | <u>M0-1</u> | <u>M0-2</u> | M0-3 |
|-----|--------------------------------|-------------|-------------|-----------|
| 1. | BASIC WELL DATA | | | |
| ~ * | Total Depth | 1572.8 | 1092.0 | 1200.2 |
| | CHF Elevation, mAMSL | 78.0 | 32.5 | 91.5 |
| | CHF Coordinates, mE | 598345.1 | 595818.6 | 596855.0 |
| | | 1450654.5 | 1450917.1 | 1449951.0 |
| | Bottom Coordinates, mE | 100004.0 | 1400011.1 | 1445551.0 |
| | mN | | | |
| | Top of Liner | 230.8 | 320.6 | 361.8 |
| | Bottom of Liner | 1560.8 | 1034.0 | 1196.9 |
| | Casing Shoe | 264.8 | 396.0 | 396.3 |
| | Kick-Off Point | 201.0 | 0.00.0 | 550.5 |
| | Date Spudded (MMDDYY) | 31782 | 42382 | 40884 |
| | Date Completed | 41282 | 51382 | 50484 |
| | bute compresed | 446.04 | 01000 | 50404 |
| 2. | PERMEABLE ZONES | | | |
| | Main Permeable Zone, From | 550 | 900 | 650 |
| | Io | 800 | 1000 | 800 |
| | Minor Permeable Zone (1), From | 300 | 500 | 900 |
| | To | 400 | 600 | 1000 |
| | (2), From | 1300 | 400 | 1100 |
| | To | 1500 | 425 | 1175 |
| | (3), From | | | |
| | To | | | |
| | (4), From | | | |
| | То | | | |
| 3. | PERMEABILITY/INJECTIVITY | | | |
| 1. | Transmissivity (dm) | 7.0 | 13.6 | 2.4 |
| | Injectivity (1/s-MPa) | 70.0 | 78.0 | 30.5 |
| | Skin Factor | -3.0 | -3.0 | -4.5 |
| | Skin Factor | -3.0 | -3.0 | -4.5 |
| 4 . | MID DISCHARGE DATA | | | |
| | Wellhead Pressure (MPag) | 0,87 | 0.55 | 0.23 |
| | Total Mass Flow (kg/s) | 34.0 | 56.7 | 17.7 |
| | Enthalpy (kj/kg) | 990 | 930 | 1010 |
| | Power Potential (MW thermal) | 33,66 | 53.66 | 17.8 |
| 5. | MISCELLANEOUS | | | |
| | A. TEMPERATURE | | | |
| | Max Measured Temperature (C) | 227 | 217 | 218 |
| | Depth | 700 | 975 | 700 |
| | KT Survey (KT-XXX) | 33 | 46 | 22 |
| | B. BLOCKAGE | | | |
| | Blockage, Depth | | | |
| | Composition | | | |
| | Date (MMDDYY) | | | 50 |
| | C. PRESSURE CONTROL POINT | | | |
| | PCP Depth | 700 | 850 | 700 |
| | Pressure (MPag) | 5.70 | 7.50 | 5.80 |
| | transfer (mag) | | | |

.

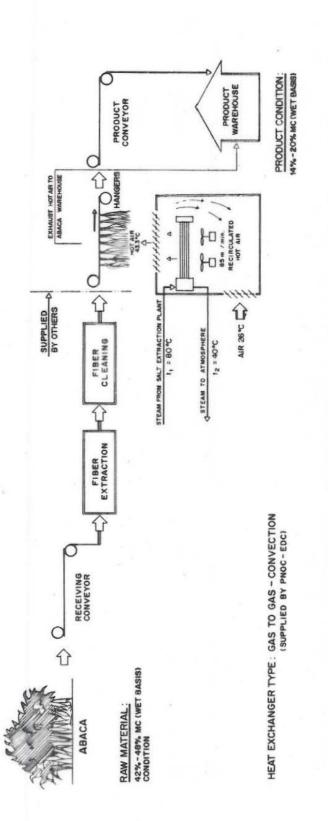




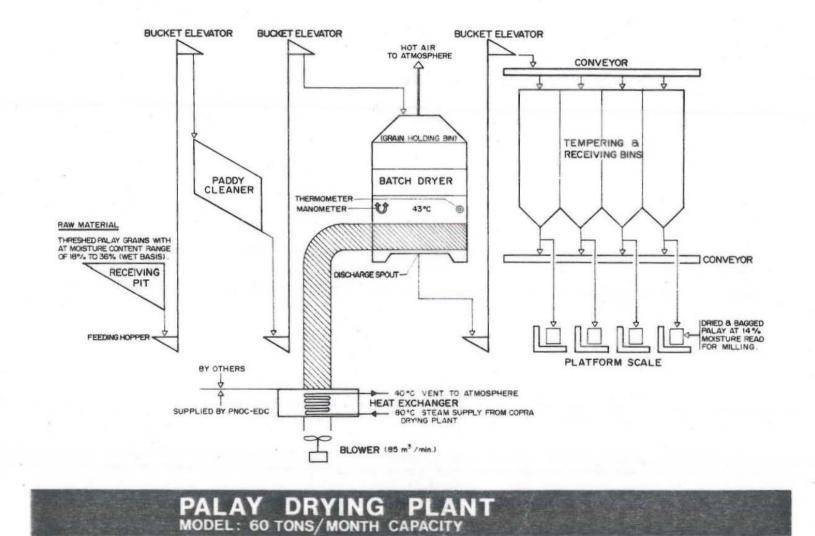
- 85 -



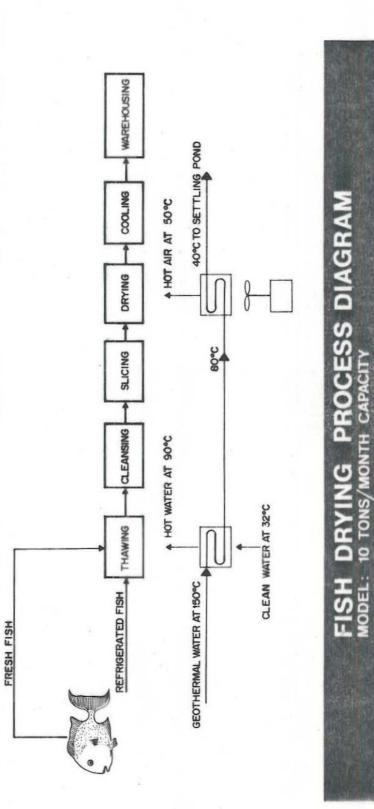
86 --







- 88 -



- 89 -

STRATEGIES RELATING TO THE EXPLORATION AND DEVELOPMENT OF A GEOTHERMAL FIELD: A CASE FOR BACON-MANITO GEOTHERMAL PROJECT, ALBAY/SORSOGON PROVINCES PHILIPPINES

Bernardo S. Tolentino¹ and Arturo P. Alcaraz² Geothermal Division, PNOC-Energy Development Corporation Philippines

INTRODUCTION

Geoscientific investigation of the Bacon-Manito geothermal project by PNOC-Energy Development Corporation (PNOC-EDC) commenced in September, 1977 after it was identified as a geothermal prospect by an earlier survey made by the Philippine Commission on Volcanology (COMVOL), now Philippine Institute of Volcanology and Seismology (PIVS). The geothermal reservation occupies a land area of about 200 sq. km. or 20,000 hectares.

The initial findings were tested with 2 medium-depth exploratory wells, MAN-1 and MAN-2. These wells were located at the upstream region of a broad low resistivity anomaly (Fig. 4) mapped using the Schlumberger resistivity survey (SRS) traversing technique with a fixed electrode spacings of AB/2 equals 250 and 500 m. The wells lacked adequate permeability needed to initiate and sustain flow, but they confirmed the presence of geothermal fluids within a thick section of andesite tuffs and lavas and encouraging temperatures towards the east. Deep vertical soundings (VES) to a maximum AB/2 of 1200 m were undertaken to substantiate these findings.

The first deep exploratory well Cawayan-1 (CN-1) was subsequently drilled in 1981 from a pad about 2 km southsoutheast of MAN-2 to confirm the direction of increasing temperature measured from the 2 medium depth wells and to test a likely permeable target inside a 20 ohm-m resistivity

¹Manager, Geoscientific Department

²Geothermal Technology Specialist/Consultant

anomaly in the Cawayan sector of the field. Well CN-1 was drilled blind with water for nearly 1400 m and was later completed to become a very successful well with a maximum downhole temperature of 270°C at 2400 m CHF and a discharge output equivalent to 11.3 MW of electric power.

Todate, there are 17 wells already completed in the development site for the first 110 MWe BacMan I geothermal power station. Four of these wells are dedicated for reinjection. Eleven of them were funded using an exploration loan grant from the World Bank.

The power facility is at present in the early design stage. Its capacity will add to the existing 660 MWe geothermal power installation in Luzon and up the nationwide total to 1041 MWe by early 1990.

In 1983, geothermal energy accounted for 7.03 MMBOE of the total energy used in the Philippines for a contribution equivalent to 7.14%. By 1984, this share rose to 8.33%, second only to hydrosources which provided 10%. At about this time, the country's dependence on foreign oil had been reduced to 58% from 64.5% in 1983.

INITIAL EXPLORATION STRATEGY

PNOC-EDC's method for initial geothermal exploration is simple and straightforward, developed through years of fruitful experience in Tongonan, Leyte and Palinpinon, Negros Oriental. In those projects, wide-ranging shallow resistivity traversing at fixed electrode spacings of 250 and 500 m was carried-out with reconnaissance to semi-detailed geological mapping and detailed geochemical investigation. Later, a VES survey was made over the promising area.

This strategy was repeated at Bacon-Manito where the prospect, like Tongonan, Palinpinon, Tiwi and Mak-Ban, is closely associated with Plio-Pleistocene andesite volcanoes (Fig. 2, 3 & Table 1). An initial model was developed at the end of the geoscientific surveys showing a possible resource at the upstream region of the broad low resistivity anomaly (Fig. 4) within which are also found hot chloride and sulfate springs. Permeability is thought to be largely due to nearly vertical faults with not-so-predominant north-south and northwest orientations.

Two medium depth exploratory wells were drilled in less than two years after full-scale surface investigations begun. Both wells reached good temperatures, however, they lack the necessary permeability to support production. Well MAN-1 has a temperature of 213°C at 1350 m (CHF) while well MAN-2 to its east has 248°C at 1620 m depth. The results from these wells were nevertheless considered a success in the geoscientific sense.

REASSESSMENT OF THE INITIAL MODEL OF THE RESOURCE

The second major step was to reassess the initial model of the field before any further exploratory drilling is undertaken. Additional resistivity work was needed to supplement the indication of increasing temperature towards the eastern highlands as demonstrated by the two medium depth wells. This additional information further extended the resistivity anomaly to the southeast (Fig. 5), indicating a possible shallow hot water outflow or an alteration zone caused by an outflow in that direction. Resistivity soundings were carried out over the Palayang Bayan sector to check the range of resistivities beneath a pile of young, fresh volcanics composed mainly of andesite lavas and pyroclastics. The sounding sections showed low resistivities beneath a highly resistive layer of 300 to 500 meters thickness.

A new closure (Fig. 5), approximating the premium region of the resource area was drawn inputing the new data and some additional geochemical information on the gas seepages near the east-southeast edge of the closure. In the developed field at Palinpinon in Negros Oriental, manifestations of large, cold gas leakages exhuding CO_2 and H_2S mainly, are found on high grounds, about 1100 m above sea level (ASL), proximate to the upflowing region of the reservoir.

The new model puts exploratory well MAN-2 almost at the center of the postulated upflow. Three deep exploratory wells were drilled between September 1981 and March 1983 to test the The distribution of the wells with respect to the model. postulated center of the resource was considered already adequate to test for the suspected center, and the two suggested outflow directions (Fig. 5). These wells are Puting-Bato-1A (PB-1A), Cawayan-1 (CN-1) and Inang Maharang-1 (IM-1). Well CN-1 was drilled first and on completion, turned out to be the discovery well of the resource. The well built up pressure after a few days then allowed to discharge by itself. Medium term testing placed the capacity of the well at 11.3 MWe. This well seems to have intersected a hot outflow in the east-southeast direction. Well IM-1, on the other hand, flowed at a rate 5.5 MWe and proved the outflow to the northerly direction.

- 94 -

Well PB-1A, which was thought to be at the center of the anticipated resource, was impermeable and colder than CN-1 (Fig. 6).

WHERE IS THE UPFLOW REGION?

The result from the 3 deep exploratory wells point to an area farther east of well CN-1 as the possible upflow region. However, further fine-tuning of available geoscientific data with substantial detailing work in the field must be done, specifically at Palayang Bayan plateau, north and northeast of CN-1, before any follow-up deep exploratory drilling can be undertaken. More VES measurements and detailed geological mapping were done in and around the plateau area after which a pre-feasibility study was made.

The pre-feasibility report presented by PNOC-EDC and KRTA concluded that the wells so far drilled have confirmed the existence of an extensive hydrothermal convection system with temperatures of at least 270°C and possibly higher. Subsurface temperature distribution, together with inferences from the pattern of both shallow and deep resistivities strongly suggest that an exploitable resource extends to the north and east of well CN-1 with possible continuation to a lesser degree to the west and south.

The report recommended further exploration/delineation drilling to confirm that the resource can support a 110-MWe development. The new set of drilling targets were Palayang Bayan-1 (PAL-1), PAL-2D, PAL-3D and PAL-4D (Fig. 7) and are distributed to the NE and NW of the highly successful well CN-1 beyond the so-called Cawayan topographic divide. Development south of this divide around CN-1 was negated by what environmental scientists of PNOC-EDC see as serious foreseeable repercussions to the ecology of the Cawayan catchment and the downstream users of the river if further roadwork and disposal of geothermal effluent are carried out inside the catchment area.

DELINEATE THE RESOURCE

The exploration/delineation drilling program went ahead to drill 6 wells, 5 of which were directional wells. Except for PAL-6D, these wells have demonstrated acceptable productive capacity during long term testing (Tables 2 and 3). Drilling strategy proceeded with an easterly bias, towards the area of Pliocene to Pleistocene volcanic cones near the center of the revised closure, C-3 (Fig. 7 & 8). This stage of the program was culminated by a Feasibility Report which estimated the recoverable energy equivalenet to be about 7140 MWe-years for the exploitable area, considering the constraints imposed by the severe topography and the reach of the biggest rig of PNOC Energy Drilling Inc., capacity 6000 m for vertical drilling. In terms of a 25-year plant life, this corresponds to an electrical output equivalent of approximately 160 MWe (Fig. 8a).

The report proposed 2 principal 2-phase pipeline corridors, one along the Masakrot ridge where PAL-5D is located and another on the floor of the Gayong river valley (Fig. 9). Water disposal is to take place by reinjection in 2 sectors, following the philosophy of deep and dispersed reinjection applied to the Palinpinon field in Negros Oriental.

BEAT THE ECONOMIC WOES

Production and delineation drilling carefully went hand in hand with two rigs operating on funds from an exploration loan from the World Bank. This loan was committed to fund the drilling of 11 delineation/production wells, starting with PAL-1, for an amount of about US\$16 million.

Well PAL-8D, a long directional well thrown to the east under Mt. Pangas, a Pleistocene volcanic edifice, produced a power potential of 15.7 MWe, the largest well in the field, so far (Fig. 8). This big success validated the proposed easterly bias of development and became the reason for changing the early conceptual design of a 2-main pipeline steam gathering system to a single pipeline system totally dependent on the eastern wells to be accessed from pads C, H and E at the head of the Gayong river valley (Fig. 10-13).

MAJOR OBSTACLE TO THE DEVELOPMENT PLAN

Present capacity from 11 tested production wells to be hooked-up to the system is 76.3 MWe. The combined injection capacity of the 4 drilled reinjection wells is 420 kg/s. The system when completed will utilize a total of 18 production wells and 6 reinjection wells including one well for condensate disposal.

Production from wells PAL-9D, 10D and 11D, all biased to the east towards the center of the revised and upgraded geoscientific closure, C-3, did not come close to PAL-8D in terms of production capacity. Well PAL-10D is hot (Table 2), in fact the hottest of the drilled wells todate at a maximum downhole temperature of 326°C, however, its production capacity is only moderate at 5.6 MWe. PAL-11D, after sometime of on-andoff testing, stayed at 7.7 MWe and PAL-9D at 3.0 MWe. This means the balance of the production wells to be collared from pads E and H may not meet the design criterion of 8 MWe average per well. What went wrong?

The strong possibility of completing low capacity production wells to fulfill the balance of the steam supply requirement of BacMan I is presently a subject of a thorough investigation by in-house specialists of PNOC-EDC. The geologists have suggested lines of evidences which taken together present a strong case for a cauldron or caldera environment at BacMan (Fig. 14, 15). This brings to light the experience undergone by UNOCAL in their Baca project situated in the Valles caldera of New Mexico. The principal parties mutually agreed in 1982 to terminate the project when difficulty in obtaining the expected steam rate from new production wells was encountered inspite of early successes. The reservoir definition and drilling problems met by UNOCAL are somehow similar to those facing BacMan today. The Baca Report also mentioned that the Comission Federal de Electricidad of Mexico is experiencing some of the same problems in developing a geothermal system in La Primavera caldera, which is geologically akin to the Valles caldera. It would seem, therefore, that there are certain inherent difficulties in developing a geothermal prospect in this kind of geologic environment.

THE FUTURE IS STILL BRIGHT

For the BacMan development to successfully proceed, there is an urgent and imperative need to establish a logical and verifiable geological explanation for the reservoir. The pursuit of the following measures is underscored:

- (1) It is important in the finalization of the developmental strategy that exploration targets for wells PAL-12D and 13D be attained. All effort is, therefore, to be exerted to overcome drilling difficulties so that targets of future wells can be reached and tested. Accurate definition of these targets is necessary if a logical and verifiable geological explanation for the reservoir is to be developed.
- (2)If drilling difficulties due to collapsing formations above the production depth prove to be unsurmountable under present day state-of-the-art on drilling practices, other sections of the resource area previously proven must be considered for development. This means drilling a limited number of wells to the east and going back to the original engineering design of using 2 main 2-phase lines, one along Masakrot ridge and another along Gayong valley floor (Fig. 9). Drilling to the south and southeast from pads at Masakrot is expected to be less problematic although this may result in more production wells to compensate for the lower production anticipated from the Masakrot area. Planners predict an average of 5 MWe per well for this sector of the field.

Wells PAL-12D and 13D were completed and tested before the end of 1985. The principal geological targets were reached by the wells, their production exceeding the 8-MWe average expected from the block with PAL-12D being rated at 12.3 MWe and PAL-13D at 9.4 MWe. At the start of 1986, a full-scale testing of the production wells scheduled for hook-up to BacMan I will be undertaken for a period of 6 months, after which the last stage of development drilling will resume. The objectives of this testing program are three-fold, viz:

- (1) Approximate the stable discharge state of the boreholes.
- (2) Verify the extent of the gas-rich zones observed in some of the production wells.
- (3) Test the effects of the known acid zones in some of the wells during long-term production.

CONCLUDING STATEMENT

PNOC-EDC is forging ahead with the development of the BacMan field fully aware of the problems which look unique to the project. Tongonan and Palinpinon were both free of the difficulty brought about by the sloughing characteristics of pyroclastic rocks in BacMan. More often than not, this problem prevents the drilling engineers from reaching the geological targets of each hole. Then the definition of the geology of the geothermal reservoir suffers accordingly.

The success of wells PAL-12D and 13D has temporarily set aside the Masakrot option, however, PNOC-EDC strategists still look at it as a very viable reserve in case something goes wrong with some of the easterly wells during exploitation. In the middle of 1986, PNOC-EDC will drill 2 deep exploratory wells at the eastern side of Mt. Pangas which is also the eastern half of the geoscientific closure, C-3, of the BacMan geothermal field. The success of this Stage II exploration program in BacMan will usher the development of a potential second 110-MWe power facility for the Luzon grid in the next 7 years or so.

PNOC-EDC is a young company. In less than 10 years though, it has put up two major operating geothermal fields in the country, namely, Tongonan and Palinpinon, and managed in the process to build a technical staff of highly experienced geoscientists, engineers and technicians totalling to about 300 people. PNOC-EDC has relied almost wholly on this pool of trained and experienced staff to bring the Bacon-Manito project to its present stage, four years away from the scheduled commissioning of the first 110-MWe BacMan I geothermal power plant in January 1990.

ACKNOWLEDGMENTS

The authors thankfully acknowledge the assistance of N.C. Vasquez whose careful review significantly improved this paper.

REFERENCES

- Alcaraz, A.P., 1985, Bac-Man Reservoir Review Report: PNOC-EDC Internal report (unpublished)
- Goldstein, N.E. and Tsang, C.F., 1983, A Review of the Lessons Learned from the DOE/Union Baca Geothermal Project and Their Application to CSDP Drilling in the Valles Caldera,

New Mexico: Workshop on CSDP Data Needs for the Baca Geothermal Field, LBL Report

- Macdonald, W.J.P. and Bibby, H., 1981, A Preliminary Assessment of the Geophysics of the Tongonan, Burauen, Biliran, Okoy and Manito Geothermal Areas: Mission Report to PNOC-EDC (unpublished)
- Obusan, R.O., 1979, The Potential of Manito Geothermal System, Southeastern Luzon, Philippines: Project for the Diploma in Energy Technology, Geothermal Institute, Department of Geology, Auckland University, New Zealand
- Panem, C.C. and Alincastre, R.S., 1985, Surface Geology of the Bacon-Manito Geothermal Reservation: Internal report (unpublished)
- PNOC-EDC, 1985, A Review of the 110 MWe BacMan I Development Strategy: Internal report (unpublished)
- PNOC-EDC/KRTA, 1982, Bacon-Manito Geothermal Project Feasibility Report: Internal report (unpublished)
- Velasco, G.Z., 1985, Local Energy Contributes 42% of the Total (local press release): Bulletin Today, January 7, 1985, p. 24
- Vergara, M.C., 1979, An Assessment of the DC Resistivity Survey of Bacon-Manito Geothemral Project: Internal report (unpublished)

Tolentino/Alcaraz 1985

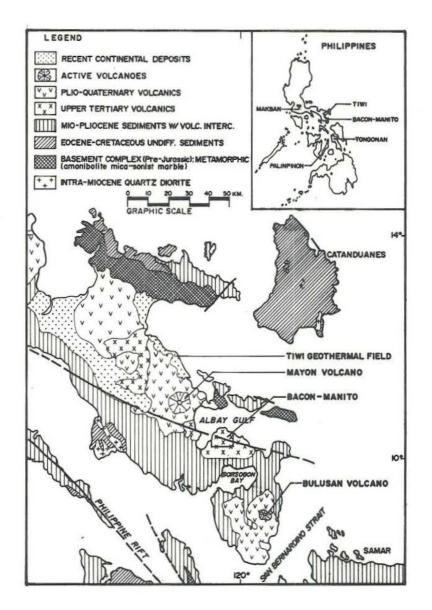
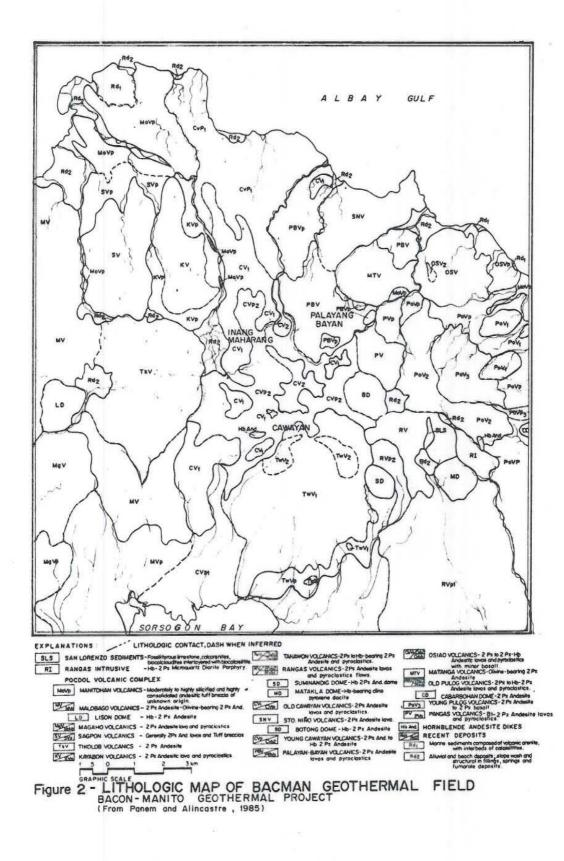


FIG. 1 REGIONAL GEOLOGIC SKETCH MAP



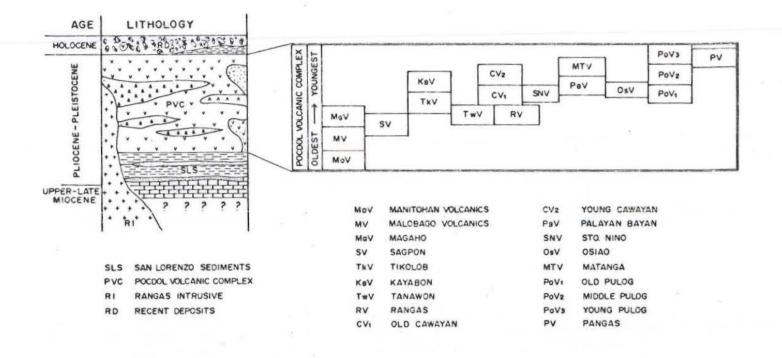
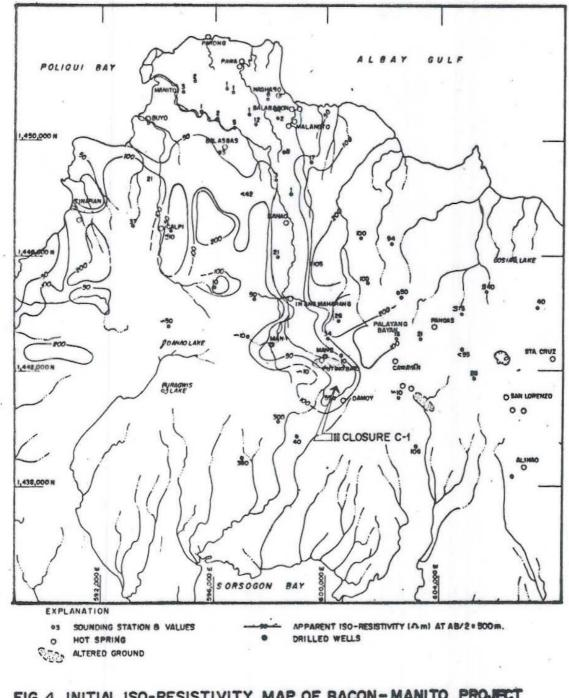
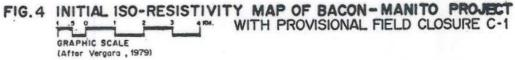


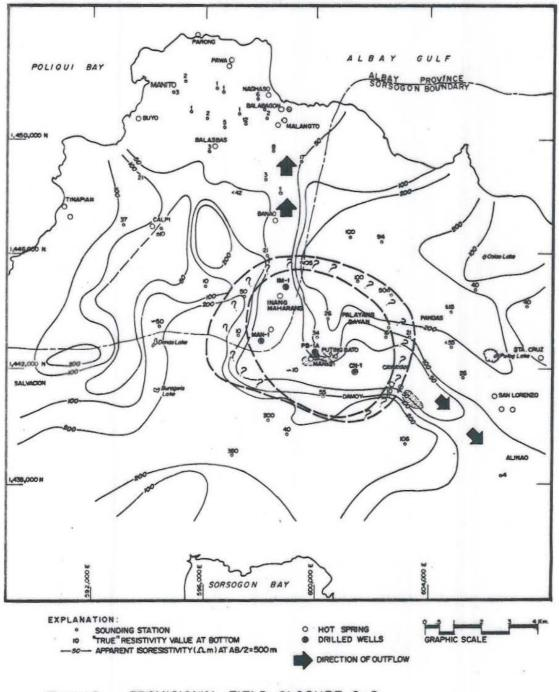
Figure 3 GENERALIZED STRATIGRAPHIC COLUMN BACON-MANITO GEOTHERMAL PROJECT (From- Panem and Alincastre, 1985)

| | MBOL | DEFINITION | DESCRIPTION OF UNIT |
|------------------------|--------|-------------------------------------|--|
| Rd ₂ | | Recent Deposit | Alluvial and beach deposits, slope wash and structural in-fillings, springs and fumarole deposits. |
| Rd 1 | | Recent Deposit | Marine sediments composed of volcanic arenite, with interbeds of calcisiltite |
| | | PRODUCT OF WHICH VOLCANIC CENTER | |
| PV/ | PVp | Pangas | Lavas and pyroclastics of younger erup- |
| PoV. | PoVp | Young Pulog | tive centers with still preserved vents and/or well-defined crater. Also with |
| MTV | | Matanga | active solfataric activity within |
| OSV. | | Young Osiao | crater, i.e., Pangas. Little altera- tion observed on rocks. Composition |
| | PBVp | | varies from two-pyroxene basaltic ande- |
| | CVp2 | Palayang Bayan Young Cawayan | site to two-pyroxene andesite with occasional occurrence of olivine and |
| °*2 | 2 2 | Young Cawayan | hornblende. |
| OSV. | | Old Osiao | Lavas and pyroclastics of moderately |
| a contra service and a | | | dissected, eroded volcanic crater with |
| PoV. PoV | 2 PoVp | Old Pullog | noted hydrothermal activity still pre- sent at Cawayan. Generally, two-pyro- |
| CV. | CVP, | Old Cawayan | xene andesite in composition with |
| SnV | 1 | Sto. Niño | occasional occurrence of hornblende andesite. |
| | | | |
| KV/H | Wp | Kayabon | Lavas and pyroclastics of moderately |
| TkV | RVp1 | Tikolob | dissected and eroded volcanic vents |
| RV | RVP2 | Rangas | which are usually occupied by volcanic |
| TwV. | T | ÷ | plugs. Locally hydrothermal altered. |
| TwV | twVp | Tanawon | Composition varies from two-pyroxene |
| SV/S | 8Vp | Sagpon | andesite to hornblende-bearing two- |
| MgV/ | MgVp | Aagaho | pyroxene andesite. |
| | | | |
| MV/M | ΙVp | Malobago | Lavas and pyroclastics of deeply dis- sected, eroded volcanic center. Locally altered with composition range from 2-px to olivine-bearing 2-px andesite |
| MoVp | , | Unknown | Moderately to highly altered tuff breccias of unknown origin. |
| SLS | | San Lorenzo Sediments | Fossiliferous limestone, calcarenite, biocalcirudites interlayered with biocalcisiltites. |
| RI | | Rangas Intrusive | Hb-two-pyroxene MicroQuartz Diorite Porphyry. |

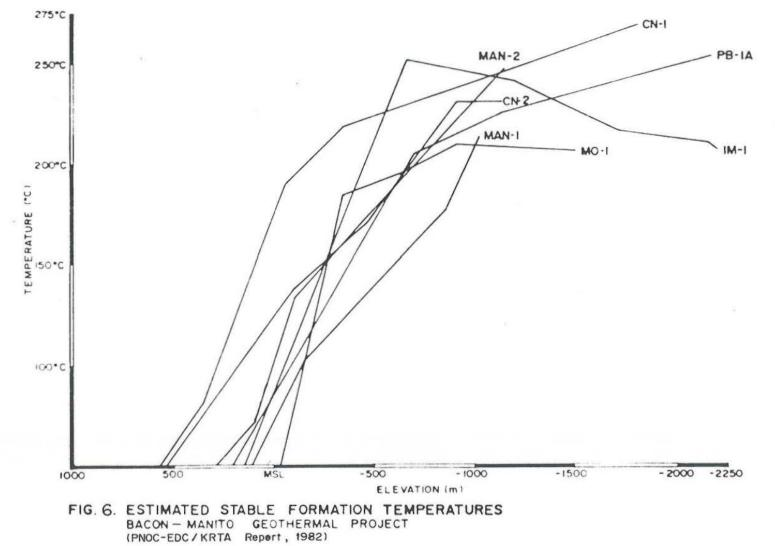
TABLE 1. STRATIGRAPHY OF BACON-MANITO GEOTHERMAL FIELD (from Panem and Alincastre, 1985)











1 109 ı.

ŝ

Table 2. BASIC WELL DATA*

| | Well Classification | <u>Well</u> | (MPag) WHP | H kj/kg | hF (kg/s) | Dryness | Mwe** | Injectivity (1/s-MPa) | Total Depth mVD | Max. Measured Temp (°C) |
|------|------------------------|-------------|---------------|------------|--------------|---------|-------|--------------------------|-----------------------|-------------------------------|
| 1. | RACMAN I Use | | | | | | | | | |
| | A. Production | PAL-1 | 0.70 | 1140 | 44.7 | 0.21 | 3.8 | 32.0 | 2480.4 | 281 |
| | | PAL-2D | 0.80 | 1520 | 37.9 | 0.40 | 6.0 | 26.0 | 2707.6 | 293 |
| | | PAL-3D | 0.74 | 1330 | 52.1 | 0.31 | 6.4 | 15.0 | 2154.0 | 285 |
| | | PAL-4D | 0.54 | 1450 | 35.2 | 0.33 | 4.7 | 11.0 | 2641.1 | 307 |
| | | PAL-7D | 0.45 | 1330 | 22.9 | 0.27 | 2.5 | 9.4 | 2153.2 | 277 |
| | | PAL-8D | 0.98 | 1680 | 82.4 | 0.48 | 15.7 | 147.0 | 2973.0 | 313 |
| | | PAL-9D | 0.65 | 1320 | 29.2 | 0.30 | 3.5 | 17.2 | 2409.3 | 280 |
| | | PAL-10D | 1.10 | 1470 | 37.3 | 0.37 | 5.6 | 31.3 | 2485.1 | 325 |
| | | PAL-11D | 1.50 | 2044 | 29.5 | 0.65 | 7.7 | . 22.4 | 1492.0 | 270 |
| | | PAL-12D | 0.96 | 1350 | 98.0 | 0.31 | 12.3 | 84.0 | 2117.5 | 298 |
| | | PAL-13D | 0.72 | 1465 | 65.4 | 0.36 | 9.4 | 41.5 | 2326.2 | 316 |
| | B. Reinjection | PAL-1RD | | | | | | 61.5 | 1852.0 | 260 |
| | | PAL-2RD | | | | | | 11.5 | 1517.9 | 275 |
| | | PAL-3RD | | | | | | 16.2 | 2103.5 | 271 |
| | | PAL-4RD | | | | | | 15.6 | 1993.1 | 217 |
| II. | Exploration | MAN-1 | 0.00 | - | 00.00 | - | 0.0 | 5.0 | 1367.8 | 214 |
| | | MAN-2 | 0.00 | - | 00.0 | - | 0.0 | 11.0 | 1636.7 | 248 |
| | | CN-1 | 0.71 | 1280 | 99.5 | 0.28 | 11.3 | 100.0 | 2553.1 | 271 |
| | | CN-2D | 0.43 | 1120 | 9.5 | - | NC | 10.0 | 1708.1 | 246 |
| | | IM-1 | 0.73 | 1050 | 76.5 | 0.17 | 5.2 | 32.0 | 2583.0 | 252 |
| | | PB-1A | 0.00 | - | 0.0 | - | 0.0 | 8.5 | 2662.1 | 255 |
| | | PAL-5D | 0.65 | 1190 | 48.7 | 0.24 | 4.6 | 20.0 | 2761.6 | 270 |
| | | PAL-6D | 0.22 | 1560 | 10.2 | - | NC | 11.0 | 2833.9 | 286 |
| 111. | For Direct | MO-1 | 0.87 | 990 | 34.0 | 0.14 | 1.9 | 70.0 | 1572.8 | 227 |
| | Application | MO-2 | 0.55 | 930 | 56.7 | 0.11 | 2.6 | 78.0 | 1092.0 | 217 |
| | | MO-3 | 0.23 | 1010 | 17.7 | - | NC | 30.5 | 1200.2 | 218 |

*As of February 28, 1986; Source - Production Section

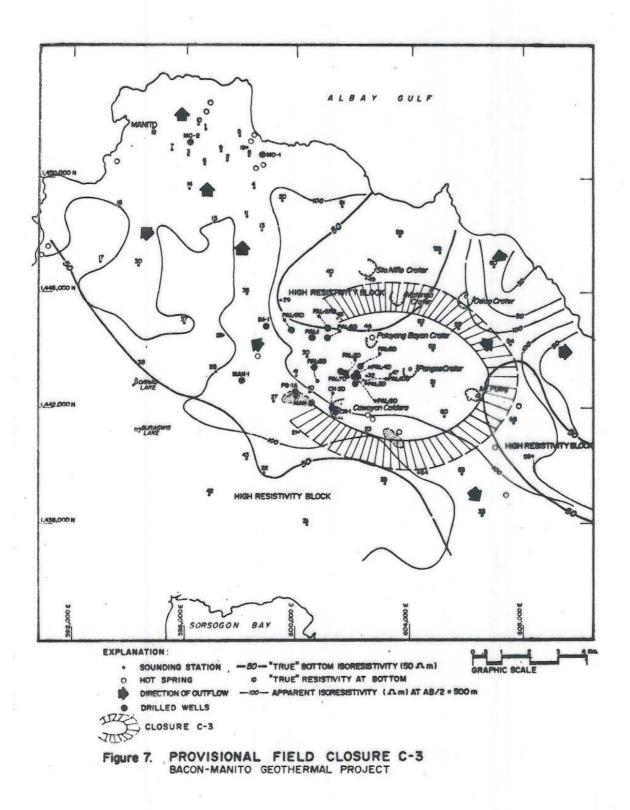
**Corrected for gas; based on 0.70 MPag separation pressure and 2.5 kg/s of steam/MWe NC - Non-commercial output

Table 3. BASIC WELL CHEMISTRY DATA*

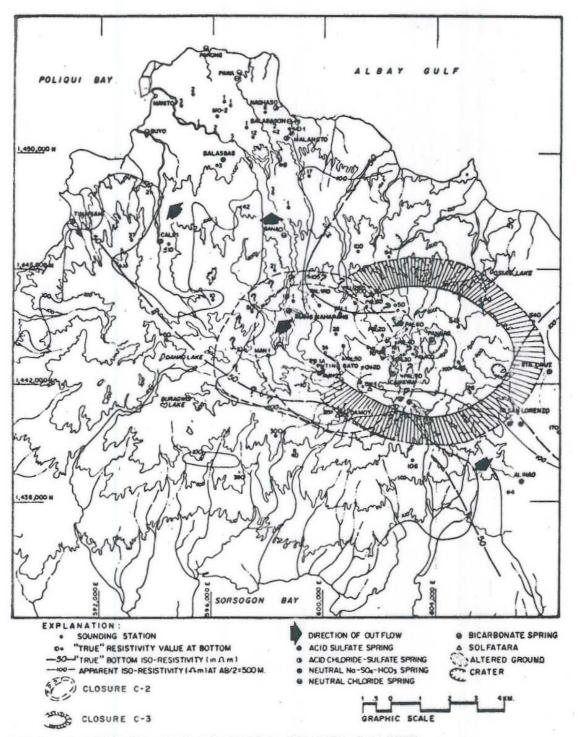
| | Well | ä v | 8 a | Cl | NOG |
|------|------------------------|-----------|-----------|-------------|--------------------|
| | Classification | Well | pH | ppm | (% wt @ 0.70 MPag) |
| Ι. | BACMAN I Use | | | | |
| | A. Production | PAL-1 | 7.8 | 8320 | 1.7 - 1.9 |
| | 41. (4) | PAL-2D | 7.0 | 8730 | 5.5 -10.1 |
| | 2 | PAL-3D | 8.1 | 9230 | 1.0 - 1.2 |
| | | PAL-4D | 7.7 | 9545 | 2.8 - 3.4 |
| | 1 | PAL-7D | 7.3 | 8960 | 1.9 - 2.0 |
| | | PAL-8D | 7.5 | 13030 | 4.2 - 4.3 |
| | | PAL-9D | 7.5 | 9360 | 1.3 - 1.4 |
| | | PAL-10D** | 7.7 | 9160 | 4.9 - 5.0 |
| | | PAL-11D | Discharge | e chemistry | not yet stable |
| | 2 E | PAL-12D | 7.7 | 10580 | 2.5 |
| | | PAL-13D | 7.2 | 10610 | 5.1 - 5.2 |
| | | | - | 0000 | 0.0 |
| | B. Reinjection | PAL-1RD | 7.9 | 8280 | 0.8 |
| | | PAL-2RD | | o discharge | |
| | | PAL-3RD | | o discharge | |
| | | PAL-4RD | Unable to | discharge | |
| 11. | Exploration | MAN-1 | Unable to | discharge | |
| | | MAN-2 | Unable to | discharge | |
| | | CN-1 | 7.7 | 8690 | 0.5 - 0.6 |
| | | CN-2D | Acidic di | scharge | |
| | 1 | IM-1 | 7.9 | 8090 | 0.6 |
| | | PB-1A | Unable to | discharge | |
| | | PAL-5D | 7.9 | 8090 | 0.4 - 0.5 |
| | | PAL-6D | Non-comme | ercial | |
| 111. | For Direct Application | MO-1 | 3.1 | 8120 | 0.6 |
| | | MO-2 | 7.8 | · 7520 | 0.8 |
| | | MO-3 | Acidic di | scharge | |

*As of February 1, 1986

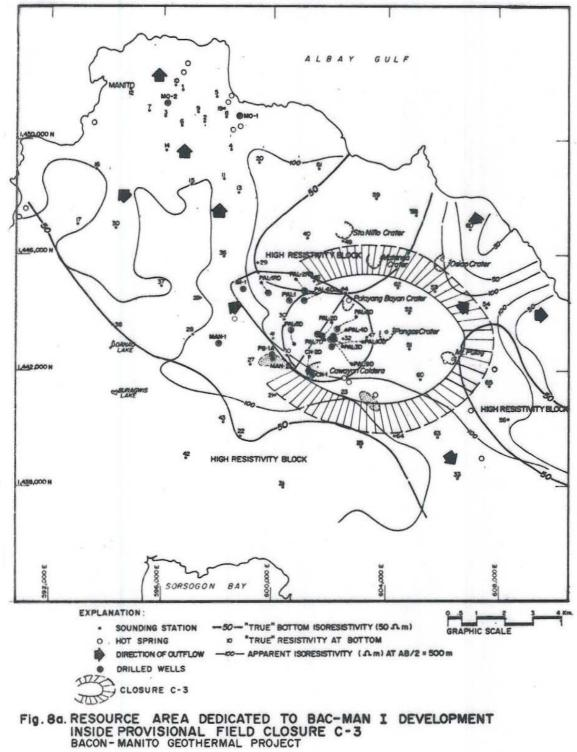
**Water samples collected from reinjection line under pressure using webre separator; all others were from the weirbox



- 112 -









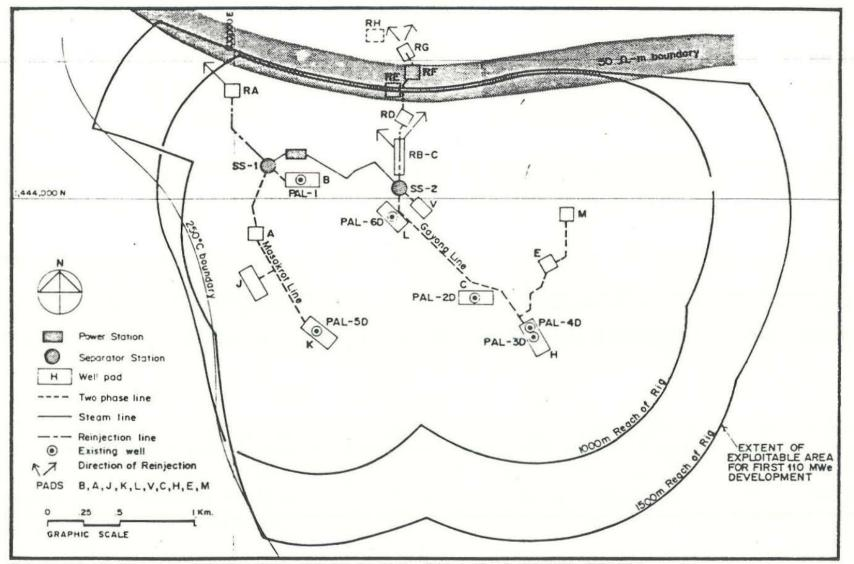
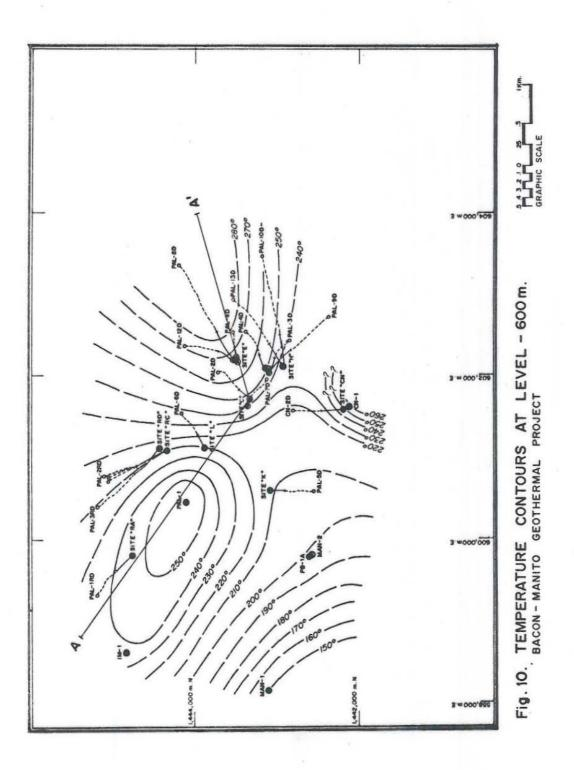
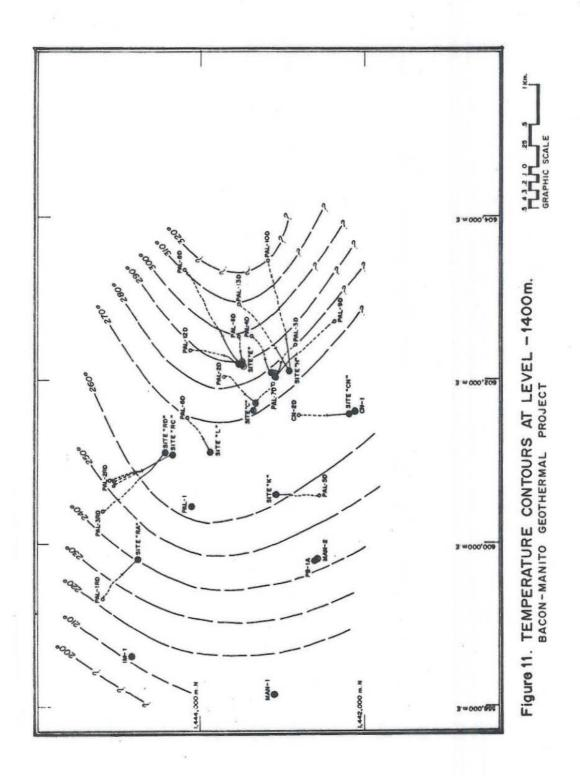
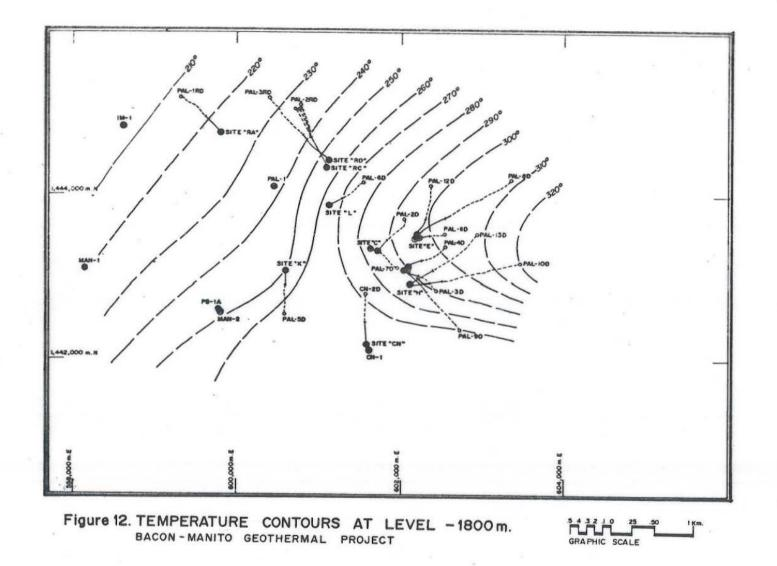


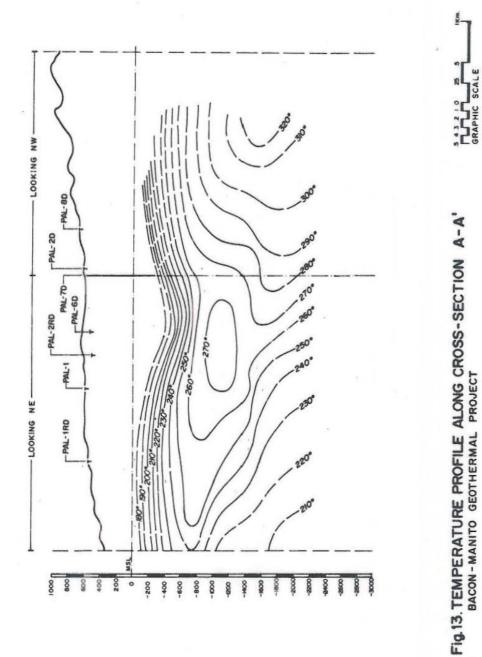
FIGURE 9. MASAKROT, GAYONG, OSIAO RIDGE, PALAYANG BAYAN SECTOR BACON - MANITO GEOTHERMAL PROJECT (After PNOC-EDC / KRTA Report, 1982)



- 116 -







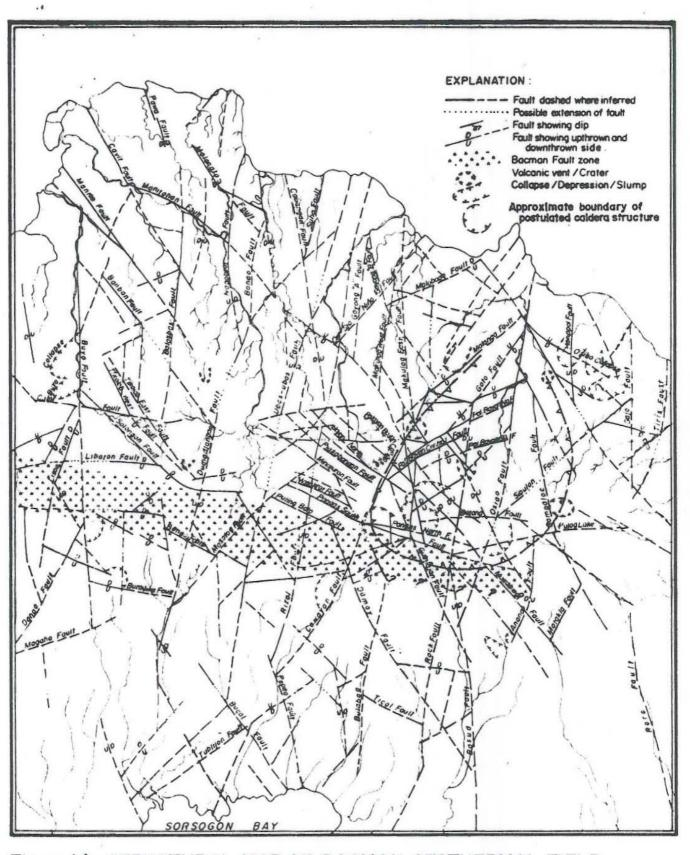
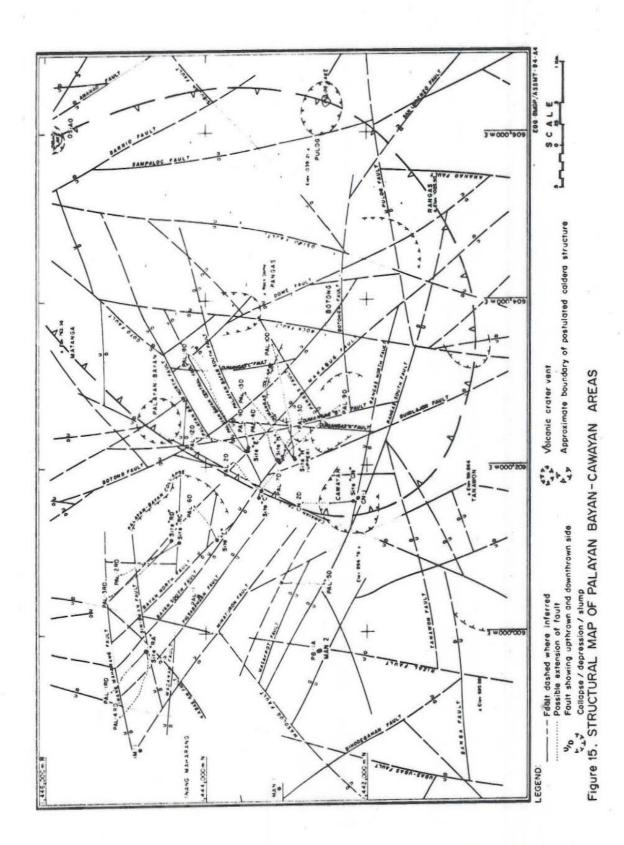


Figure 14. STRUCTURAL MAP OF BACMAN GEOTHERMAL FIELD

GRAPHIC SCALE



THE PALINPINON GEOTHERMAL FIELD, VALENCIA, NEGROS ORIENTAL, PHILIPPINES: A CASE FOR A COMPACT DEVELOPMENT SCHEME

by

Bernardo S. Tolentino Energy Development Corporation Philippine National Oil Company

INTRODUCTION

Initial exploration studies at Palinpinon (Fig. 1) were made in mid-1973 by the Philippine Commission on Volcanology (COMVOL) now Philippine Institute of Volcanology and Seismology (PIVS). These surveys mapped the area along the coalescing slopes of Mt. Cuernos de Negros and Mt. Guinsayawan where a large number of surface thermal manifestations are found, primarily along the banks of Okoy River. At elevations greater than 300 m, sulfate springs and steam-heated grounds are found. The emergence of chloride springs starts at about 200 m above sea level.

In 1975, the new Geothermal Division of National Power Corporation (NPC) continued the work started by COMVOL. One year later, PNOC-Energy Development Corporation (PNOC-EDC) took over the project and the pace of exploration activities doubled from thereon.

Two shallow exploratory wells were drilled to about 600 m in late 1976 as soon as the initial resistivity data showed a closure about the main thermal features. Both wells intersected a strong cross flow believed to be an outflow originating from the west of well Negros-1 (N-1). The temperature of this well is 206 deg. C while well N-2 has 175 deg. C or a difference of 31 deg. C over a distance of 4.5 km between the two-wells (Fig. 2). In 1978, five exploratory wells were drilled over a depth range of 971 m to 2130 m. These are wells N-3, OK-1, OK-2, OK-3, OK-4 and OK-5. These wells confirm a sector of the resource believed to be adequate for at least a 100-MWe development. In 1980, drilling of production/delineation wells started. Three years later, a 112.5-MWe geothermal power plant, consisting of 3 x 37.5 MW units was commissioned to supply both the domestic and industrial energy requirements of the two Negros provinces. The major industrial consumers were the mining companies with the sugar mills constituting a small minority.

At present, the 112.5-MWe Palinpinon geothermal power facility stands as a showcase featuring a compact reticulation system made up of 21 production and 10 reinjection wells. Eighteen of the production wells were drilled directionally to access the resource from four multi-cellared pads. On the other hand, the reinjection wells were all directionally drilled away from the production borefield (Fig. 3).

Exploratory wells drilled inside the western half of the resistivity anomaly demonstrated the feasibility of a second geothermal power station at the Nasuji-Sogongon area (Fig. 4). Eleven of the fifteen exploration/delineation wells drilled there has a tested output equivalent to 75 MWe. Assessment made of this sector showed it is capable of supporting another 100 MWe power facility. Most likely, the development plan will follow the scheme of Palinpinon I because of the severity of the terrain in this area.

CONSTRAINTS TO A CONVENTIONAL DEVELOPMENT SCHEME

The development of Tongonan I in Leyte features an almost conventional approach wherein the required number of wells to supply the steam to the power station were drilled vertically to reach the nearly lateral permeable contact zone between the Mahi-ao intrusive complex and the overlying andesite (Fig. 5 and 5A). The terrain allowed a well pad distribution wherein which a reasonable well interval can be maintained. Because of good permeabilities demonstrated by the exploratory/delineation wells, a spacing of not more than 200 m between production wells was deemed satisfactory for a sound exploitation of the Mahi-ao/ Sambaloran sector of the Tongonan geothermal resource (Fig. 6).

The development of the Palinpinon field presented three main constraints which negated the conventional approach that so far seemed to have worked pretty well in Tongonan. These constraints are summarized as follows:

Tight Terrain

All known geothermal areas in the Philippines are directly related to dormant/extinct andesite volcanoes in steep Plio-Pleistocene volcanic terranes (Fig. 7). In Palinpinon, the elevation over the resource area ranges from 730 m to 1200 m, allowing very little flattish surface for the necessary infrastructures such as well pads, separator stations, pipeline corridors and the power plant itself. A mere 45 hectares of land has to accommodate all surface civil works consisting of four 18 directional multi-cellar well pads for 3 and 3 vertical production wells, multicellar pads for 10-reinjection wells, a 12-vessel separator station, the entire surface reticulation system and the 112.5-MW power station, cooling tower and switchyard (Fig. 8).

Need for a Distant Reinjection Sector Relative to the Main Production Borefield

While many countries have already undertaken reinjection studies in their respective geothermal fields, e.g. Japan, Mexico, El Salvador, New Zealand and Iceland, much has remained uncertain about the good and deliterious effects of reinjected brine to the geothermal reservoir undergoing a so-called managed exploitation. PNOC-EDC has maintained a very cautious attitude and approach to this problem. In Palinpinon, for example, our reinjection policy was made to contain the following practical elements:

- (a) Reinject as far away as possible from the production boreholes;
- (b) Reinject as deep into the outflow as may be allowed by the hydrology of the geothermal system;
- (c) Disperse the reinjected brine.

In an area as tight as Palinpinon's, the above conditions could only be met by drilling directionally to the north of the production field. To attain better dispersion and management of the reinjected brine, the reinjection wells were drilled in three groups to the NE, N and NW. PNOC-EDC finds out though that the distances between bottoms of production and reinjection wells cannot really be separated real far for lack of ample pad space notwithstanding the limits imposed by the capacity of the rig and the sound economics of the steam gathering and effluent disposal system. In most of the directional wells, a throw of about 1.5 km was attained with the rigs. On completion of the scheme, therefore, we see that between bottoms of production and reinjection wells, the nearest distance is about 500 m, the farthest approximately 2300 m (Fig. 3).

Fault Controlled Permeabilities

Circulation of thermal fluids in the system is thought to be controlled mainly by a network of high angle faults which strike NE and NW. This scenario became evident after delineation wells Okoy-7, Okoy-9 and Okoy-10 had been completed and tested. Horizontal permeability is interpreted to be minor, provided by lavas and breccias of the Southern Negros formation (SNf) and the Okoy sedimentary formation. Directional drilling has provided the desired flexibility for targetting to as many productive fault-related open fractures as possible, an objective which can be hardly met had the project developers opt to drill vertical wells.

ADVANTAGES FAVORING A COMPACT DEVELOPMENT SCHEME

There are several advantages that can be realized in applying a compact development strategy. These are:

- 1. More faults are intersected by well: Certainly, intersecting more faults do not guarantee a full success in terms of attaining large production. What really matters is that the right structures are the ones intersected by the well. Directional drilling, therefore, becomes a mandate in exploring and delineating a geothermal field whose reservoir hydrology is largely influenced by faults. With this technique, more geologic structures are explored and tested early in the drilling program. This information becomes extremely important in later planning the development strategy for the field. The Palinpinon project is such a case. The most important observation that can be drawn from the experience at Palinpinon is the fact that later wells were more successful as they were planned and designed to reach known producer faults verified from exploration/delineation wells drilled earlier (Fig. 3).
- 2. Limited civil works: In a compact development, this advantage is the one that is most visible. Not only is it environmentally healthy, it is also economical from the maintainance point of view shorter roads and lesser number of well pads facilitating easy access to pipes, valves and pressure vessels. In a tight terrain like Palinpinon's, scattering the pads for 21 production wells and 10 reinjection wells over the 16 sq. km. resource area is not only a tall order for the civil engineers, but also a strategy that requires extensive expenditures especially so if the environmental sanctions are followed. One requirement in constructing roads and pads in steep countries is to haul the spoils

to a specified dumping site which in Palinpinon would be some 15 to 20 km dowstream of the construction site.

- 3. The wellhead can be maintained at a low elevations relative to the piezometric surface of the reservoir In Palinpinon, wells have to be stimulated to fluid: start discharge because of the depressed water level of the geothermal reservoir. At the site of Palinpinon I in Puhagan, wells have to be stimulated by compressed air to start discharge. The elevation at this location is around 730 m. In Nasuji-Sogongon, site of the proposed Palinpinon-II power station, discharge can be commenced only by stimulating the well with 2-phase fluid from a nearby discharging well or from a package boiler if the area is still in the very early stage of exploratory drilling. In Palinpinon, PNOC-EDC was able to bring down the elevation of the drill pads because of the flexibility that was offered by directional drilling technology. From the map (Fig. 3), one would easily see that most if not all of the drilling targets are underneath very high and precipitous terrain.
- 4. Ease in security and maintainance of wellheads, pipelines, roads and well pads over the long term: It is difficult to put numbers to quantify this advantage, however, common sense will tell us that lower security and maintainance cost can be easily realized in such a scheme. The movement of the operating and maintainance crews between wells is minimal with shorter roads and a few well pads to upkeep. All of these will redound to long term savings for the field operator.

In the case of Palinpinon-I, one would easily see the advantages that can be realized in using directional wells for the development of the field far outweigh the disadvantage of higher development cost. PNOC-EDC estimated that the developer must spend an additional 15% to 25% per directional well over the cost of drilling an equivalent vertical well.

This additional cost includes rental of directional drilling tools and services and the cost of possibly longer drilling time that has to be spent in the hole due to drag and other difficulties attendant to drilling directional wells such as the more frequent incidents of tight spots. All this additional cost, however, can be overcome by cheaper land development expenses and shorter and compact fluid gathering and disposal system. Over the long term, savings must also be realized in lower security, maintenance and operating cost as a compact steam-gathering system and plant facility would mean reduced operating and maintenance personnel and vehicular movements within the installation.

There is one reservoir-related disadvantage that we cannot quantify yet and this is the closer spacing between wells that could develop within the shallower production zones of the field. In the development of Palinpinon-I, PNOC-EDC took caution by casing off the shallow production zones from 700 m to 1100 m CHF in about 26% of the 21 production wells. This is done to preclude possible early interference between wells during the economic life of the power station.

CONCLUDING STATEMENT

As a whole, the Palinpinon-I geothermal field is an engineering showcase of a compact development scheme over a resource expected to supply an equivalent of 120 MWe of steam energy to a 112.5 MWe power station over a sustained 25-year operation. Chances are, this compact system is the only one existing in the world today. In addition to its being compact, another unique feature of steam-gathering system is that it is supplying a nonbaseload power market, which is not a usual case for big geothermal power plants operating at capacities of 100 MWe or greater.

The cost of field development of Palinpinon-I is USD845,330/ MW installed. The cost of power plant facility is USD537,680/MW installed. In 1985, electricity cost for geothermal based on country economics is 38-45 mills/kwh against 47 mills/kwh using oil as source of energy (Table 1). With such a slight advantage and the continuing decline in oil prices, a development strategy of this nature may not be economically viable in the near future except when the Philippines would desire to protect its national interest being a non-oil producing nation. The Bacon-Manito field in the provinces of Albay and Sorsogon, Southern Luzon (Fig. 7) is scheduled to supply an additional 110 MWe to the Luzon grid by 1989 using the compact development scheme applied in Palinpinon-I.

BIBLIOGRAPHY

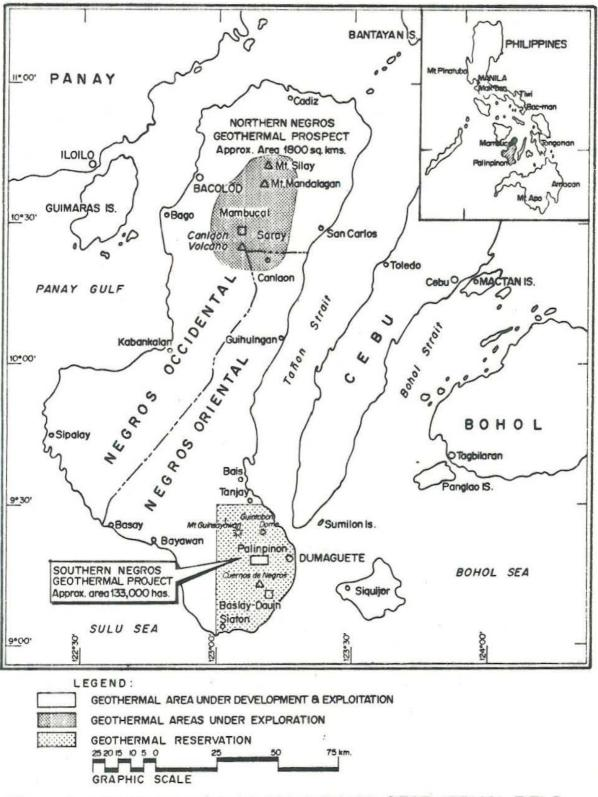
- Alcaraz, Arturo, 1985 Geothermal Plumbing System of Puhagan, Southern Negros Geothermal Field, Philippines; Proceedings of the 1985 International Symposium on Geothermal Energy, Geothermal Resource Council, Kailua-Kona, Hawaii
- Geothermex, Inc., 1982 An Evaluation of the Geothermal Reservoir at Palinpinon, Negros Oriental, the Philippines; Unpublished report of the National Power Corporation (NPC)
- Maunder, Brian R.; Brodie, Angus J. and Tolentino, Bernardo S., 1981 - The Palinpinon Geothermal Resource, Negros, Republic of the Philippines: An Exploration Case History; Proceedings of the First Pacific Geothermal Conference, Auckland, New Zealand; November 1981
- Pornuevo, Jesus B. and Obusan, Ramon D., 1982 Structural Mapping of Nasuji-Sogongon and Puhagan Sectors, Southern Negros Geothermal Field, Negros Oriental, Philippines; Unpublished Internal Report
- Pornuevo, Jesus B. and Ogena, Manuel S., 1985 Geological Factors Affecting Permeabilities in Southern Negros Geothermal Field, 6th Annual PNOC-EDC Geoscientific Workshop and Geothermal Conference, Tongonan Geothermal Project, Leyte, Philippines, April 3-5, 1984
- Tolentino, Bernardo S. and Buning, Balbino C., 1985 The Philippines Geothermal Potential and Its Development: An Update, Proceedings of the 1985 International Symposium on Geothermal Energy, GRC, August 26-30, 1985, Kailua-Kona, Hawaii, pp. 157-174
- Tolentino, Bernardo S., et.al., 1985 Strategies Relating to the Exploration and Development of a Geothermal Field: A Case for Bacon-Manito Geothermal Project, Albay/Sorsogon Provinces, Luzon, Philippines, Proceedings of the 1985 International Symposium on Geothermal Energy, Geothermal Resources Council, August 26-30, 1985, Kailua-Kona, Hawaii, pp. 379-386
- Vasquez, Nazario C., 1985 The First Two Years of Operation of Tongonan I, Leyte, Philippines, A Variable Load Geothermal Power Plant, 1985 International Symposium on Geothermal Energy, Geothermal Resources Council, August 26-30, 1985, Kailua-Kona, Hawaii, pp. 387-396

Table 1

COMPARATIVE SUMMARY GEOTHERMAL VS OTHER ALTERNATIVES COUNTRY ECONOMICS

| | INVESTMENT LEVEL | FUEL COST MILLS/KWH | ELECTRICITY COST MILLS/KWH |
|------------|---------------------|------------------------|-------------------------------|
| GEOTHERMAL | \$600/KW - \$800/KW | 25 - 28 | 38 - 45 |
| COAL | \$1,200/KW | 20 - 22 | 47 - 49 |
| NUCLEAR* | \$3,000/KW | 8 | 72 |
| HYDRO | \$2,500/KW | - | 45 |
| OIL | \$1,000/KW | 25 | 47 |

*Bataan Nuclear Plant (7.20.85) - 133 -





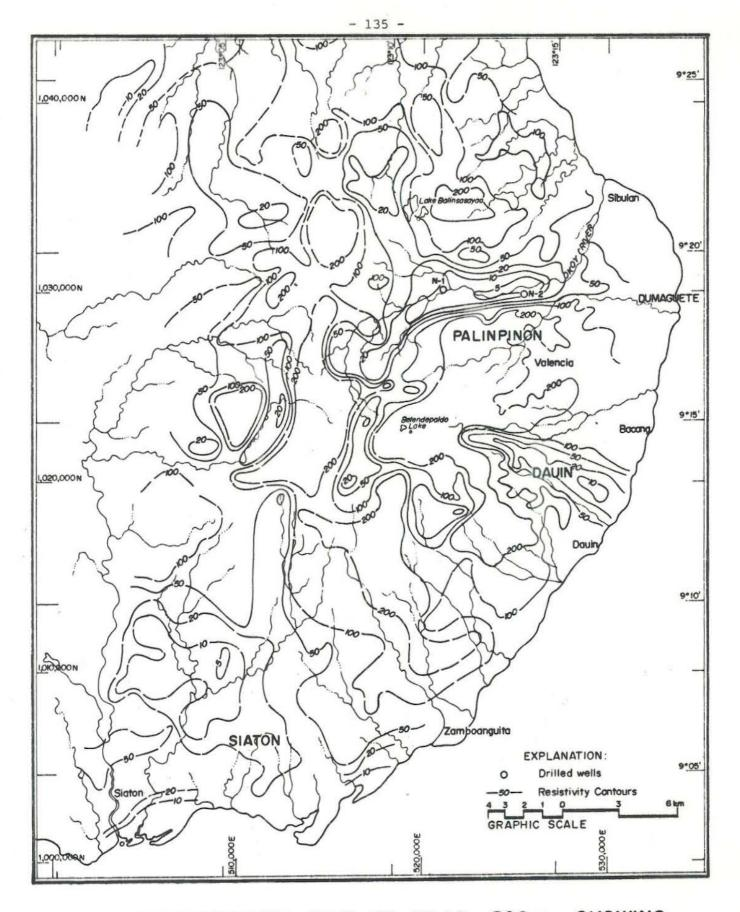
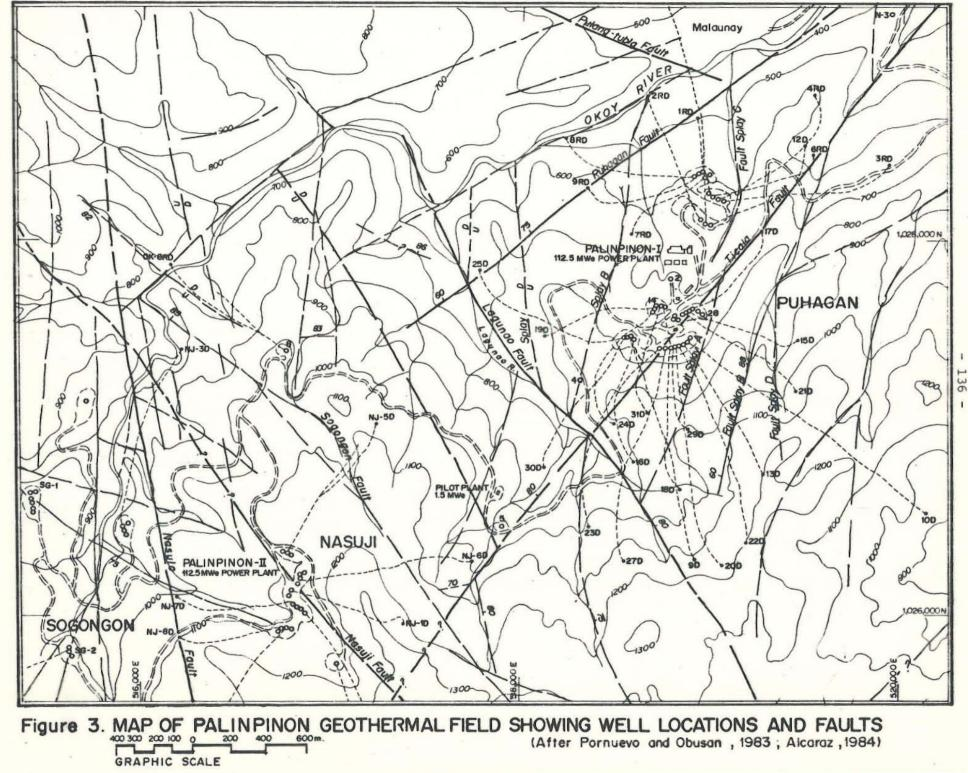
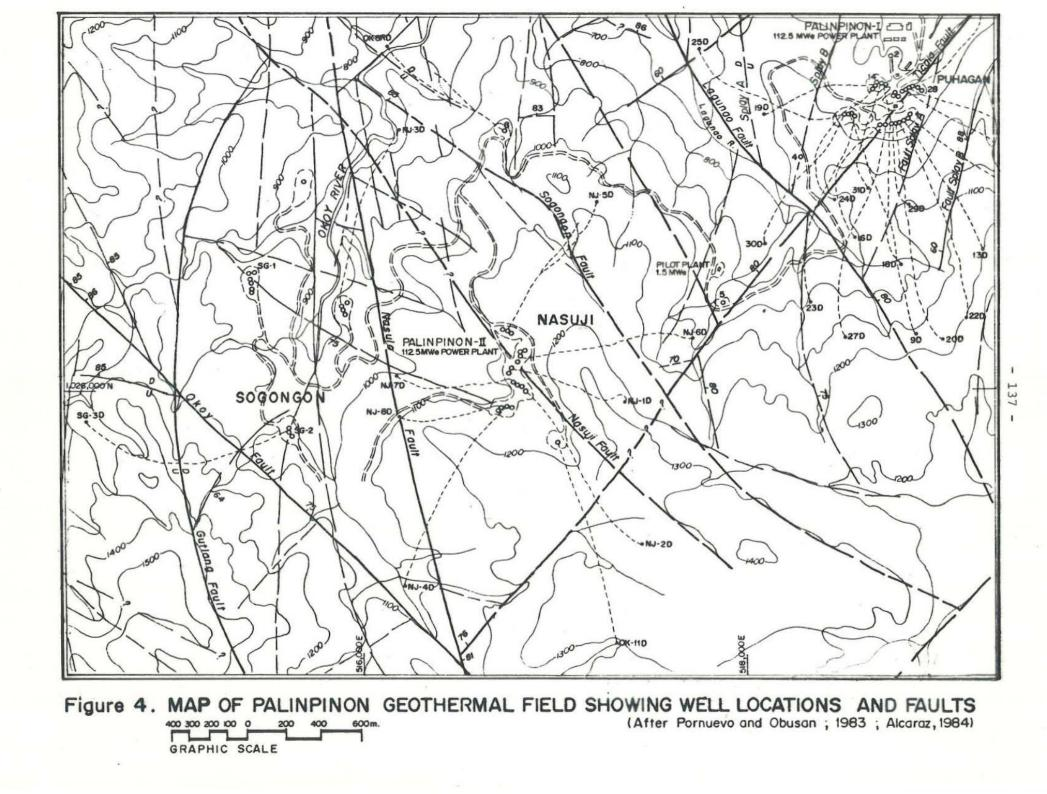
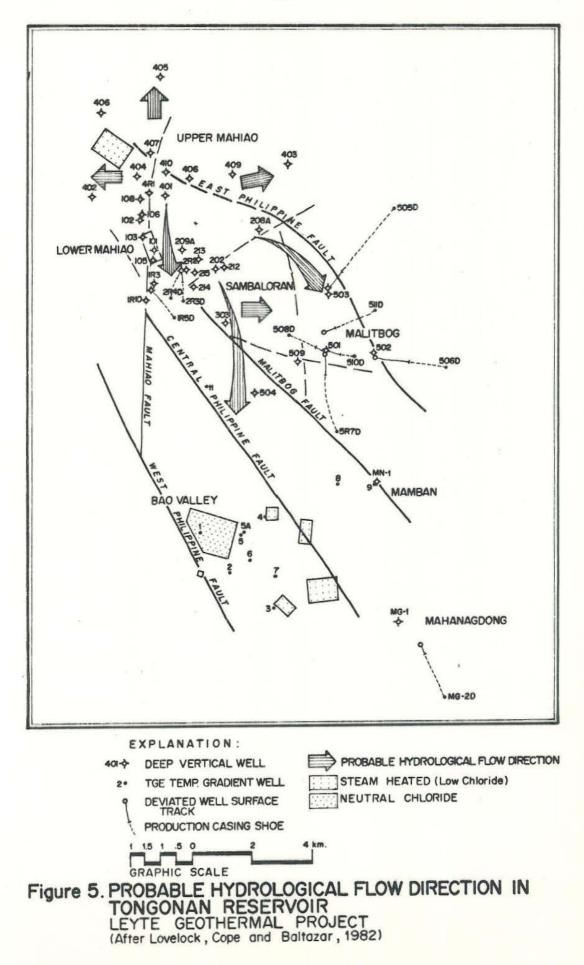


Figure 2. ISORESISTIVITY MAP AT AB/2 = 500 m SHOWING PALINPINON FIELD & LOCATION OF SHALLOW EXPLORATORY WELLS N-1 & N-2 INSIDE THE OKOY RESISTIVITY ANOMALY SOUTHERN NEGROS GEOTHERMAL PROJECT







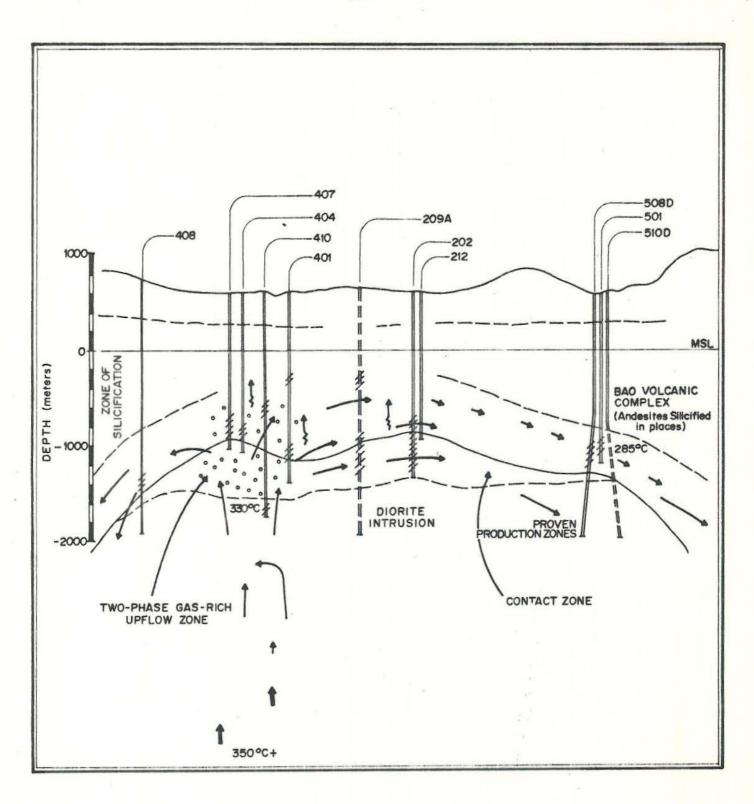
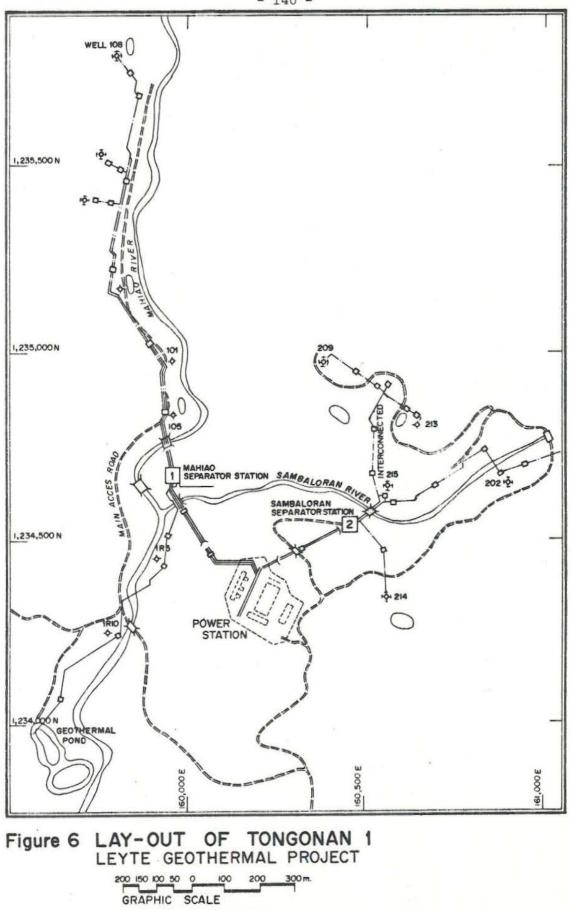
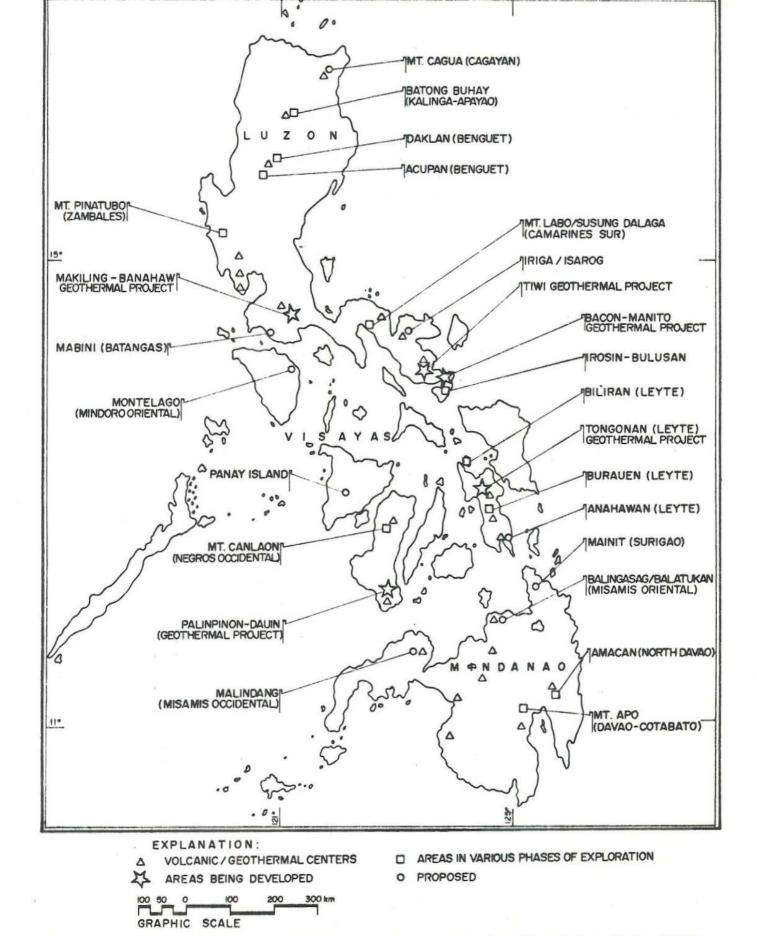


Figure 5A. SECTION ALONG WELL 408 TO WELL 510 TONGONAN GEOTHERMAL PROJECT, LEYTE, PHILIPPINES



(After Vasquez, 1985)

Figure 7. PHILIPPINE GEOTHERMAL AREAS & VOLCANIC CENTERS



- 141 -

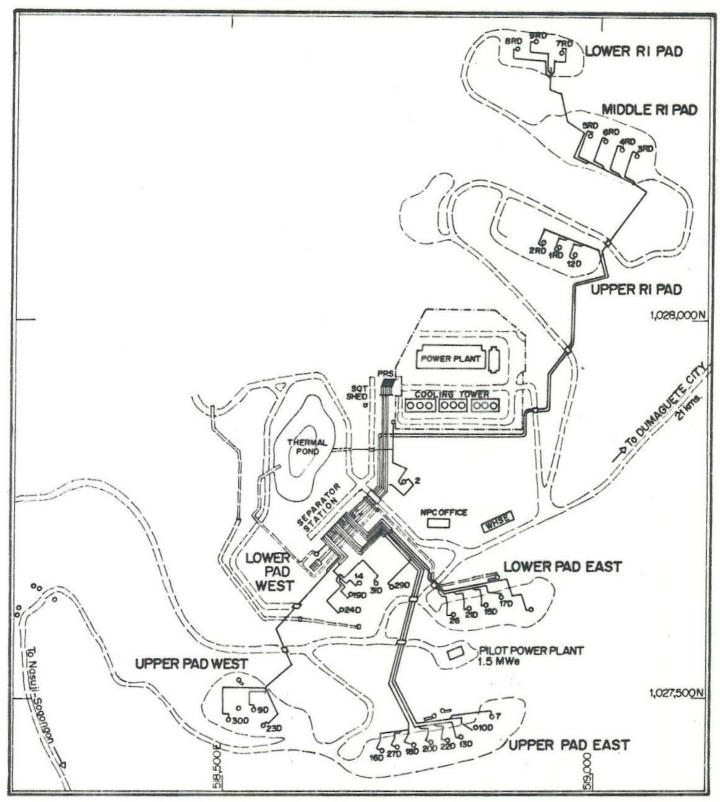


Figure 8. STEAM GATHERING AND EFFLUENT DISPOSAL SYSTEM OF 112.5 MW PALINPINON - I GEOTHERMAL POWER PLANT SOUTHERN NEGROS GEOTHERMAL PROJECT

BASIC PRE-EXPLOITATION WELL DATA Palinpinon Geothermal Field, Negros Or., Philippines

| Well Name | Date Completed | Type/Use of Well | Total Depth | P | ermeable Zones |
|--------------|-------------------|---------------------|----------------|---|-------------------|
| | | | | | |
| OK-1 | 04/07/78 | Vertical, | 1979 | Main: | 1240-1360 |
| | | Exploratory | | Minor: | 1900-1970 |
| 0K-2 | 05/29/78 | | 1164 | Main; | 940-1100 |
| | | | | Minor: | 780- 830 |
|)K-3 | 08/19/78 | | 1522 | Main: | 670- 750 |
| | | | | | 1030-1150 |
| DK-4 | 09/17/78 | | 2130 | Main: | 980-1065 |
| | 0111110 | | 2.00 | Minor: | 800- 900 |
| DK-5 | 12/02/78 | | 1975 | Main. | 1450-1550 |
| JN 0 | 12/02/70 | | 13/0 | 110000000000000000000000000000000000000 | 1100-1200 |
| JK-6 | 01/21/80 | | 2771 | Main: | 2300-2700 |
| | 01121700 | | 2772 | 100000000 | 1340-1550 |
| DK-7 | 04/05/80 | Vertical, | 2883 | Maint | 2600-2800 |
| | 04703700 | Production | 1000 | | 1550-1700 |
|)K-8 | 08/07/80 | | 2982 | Main: | 2300-2400 |
| JIC U | 547 077 40 | | | | 1700-1900 |
|)K-9D | 10/24/80 | Directional, | 2543 | Main: | 2105-2280 |
| | | Production | | | 1425-1590 |
| (-100 | 10/03/81 | | 2436 | Main: | 1300-1500 |
| | | | | | 2350-2436 |
| (-11D | 03/20/81 | Directional, | 2461 | Main: | 2330-2450 |
| 1 17.575 | 2010-001000 | Exploratory | | Minor: | 1430-1570 |
| V-13D | 07/07/81 | Directional, | 2697 | Main: | 1400-1530 |
| | | Production | | Minor: | 1625-1900 |
| | | | | | 1950-2050 |
| PN-14 | 05/12/82 | Vertical, | 3078 | Main: | 2600-2900 |
| | | Production | | Minor: | 1400-1500 |
| | | | | | 2100-1400 |
| V-15D | 09/02/81 | Directional, | 2716 | Main: | 1555-1650 |
| | | Production | | Minor: | 2075-2125 |
| | | E States | | | 1175-1270 |

| Well Name | Date Completed | Type/Use of Well | Total Depth | P | ermeable Zones |
|--------------|--|---------------------|---|--------|-------------------|
| FN-16D | 07/23/82 | Directional, | 3105 | Main: | 1860-2430 |
| IN LOU | 01125/01 | Production | | | 2800-2944 |
| PN-17D | 11/18/81 | | 2954 | Main: | 1930-2080 |
| | | | | Minor: | 1565-1650 2950 |
| PN-18D | 10/05/82 | | 3147 | Main: | 1950-2140 |
| | | | | Minor: | 2620-2990 |
| | | | | | 1500-1655 |
| PN-19D | 03/10/82 | | 3024 | | 2050-2800 |
| | | | | Minor: | 1270-1370 |
| PN-20D | 09/22/82 | | 2691 | Main: | 1720-1950 |
| | | | | Minor: | 1200-1400 |
| PN-21D | 05/30/82 | | 2862 | Main: | 2100-2200 |
| | | | 1999 - 1999 - 1999 - 1999 - 1999 - 1999 - 1999 - 1999 - 1999 - 1999 - 1999 - 1999 - 1999 - 1999 - 1999 - 1999 - | Minor: | 1180-1250 |
| | | | | | 1625-1720 |
| PN-22D | 08/21/82 | | 2699 | Main: | 1460-1800 |
| | | | | Minor: | 2060-2370 |
| | | | | | 2620 |
| PN-23D | 11/08/82 | | 2879 | | 1900-2300 |
| | | | | Minor: | 1300-1615 |
| | | | | | 2550 |
| PN-24D | 07/29/82 | | 3106 | Main: | 1850-2040 |
| | | | | Minor: | 1400-1550 |
| | | | | | 2780-2900 |
| PN-250 | 01/29/83 | | 3329 | Main: | 3000-3250 |
| | 1 | | | Minor: | 1550-1750 |
| PN-26 | 10/03/82 | Vertical, | 2774 | Main: | 1600-1700 |
| | | Production | | Minor: | 1900-2000 |
| | | | | | 2100-2350 |
| PN-27D | 02/08/83 | Directional, | 2860 | Main: | 1230-1580 |
| | | Production | | Minor: | 1925-2185 |
| | | | | | 2715-2850 |
| PN-28 | 04/03/83 | Vertical, | 2893 | Main: | 1400-1600 |
| | 10 - 1 - 1 - 1 - 1 - 1 - 1 - 1 - 1 - 1 - | Production | | Minor: | 1100-1200 |
| | | | | | 2450-2700 |

| Well Name | | Type/Use of Well | Total Depth | | rmeable Zones |
|--------------|----------|-----------------------------|----------------|-----------------|-------------------------------------|
| PN-29D | 06/05/83 | Directional, Production | 2808 | | 1425-1650 2040-2300 2450-2550 |
| PN-30D | 06/10/83 | | 2921 | | 1800-2050 1300-1430 2770-2870 |
| PN-31D | 09/21/83 | , | 2696 | | 1000-1100 2600-2590 2130-2330 |
| OK-12RD | 04/23/81 | Directional, Reinjection | 1935 | Main: Minor: | 1935 1375-1645 |
| PN-1RD | 04/22/82 | ć | 2941 | | 1380-1480 1770-1950 2740-2780 |
| PN-2RD | 07/10/82 | • | 3394 | | 2550-2730 1200-1570 3100-3310 |
| PN-3RD | 09/14/82 | | 3132 | | 2800-3000 2200-2400 |
| PN-4RD | 11/29/82 | • | 3085 | | 1800-2050 2759-2881 1920-2297 |
| PN-5RD | 04/27/83 | · | 2541 | Minor: | 1350-1550 1060-1120 1700-1900 |
| PN-6RD | 06/17/83 | | 2589 | | 1740-1930 900-1170 1360-1550 |
| PN-7RD | 08/01/83 | | 2562 | | 2400-2560 700- 850 980-1270 |
| PN-8PD | 08/17/83 | • | 2929 | | 1640-1920 875- 970 1060-1260 |

| Well Name | Date Completed | Type <mark>/Us</mark> e of Well | Total Depth | Pe | rmeable Zones |
|--------------|-------------------|------------------------------------|----------------|-----------------|-------------------------------------|
| PN-9RD | 11/02/83 | Directional, Reinjection | 3039 | | 2620-2915 1200-1375 2400-2525 |
| NJ-1D | 02/02/82 | Directional, Exploratory | 2848 | | 1710-1905 2300-2500 |
| NJ-2D | 10/15/82 | • | 2892 | Summer of the | 2510-2770 1890-2100 |
| NJ-3D | 02/26/83 | | 2693 | | 1675-1915 2310-2460 2670-2690 |
| NJ-4D | 04/21/83 | | 2761 | | 2080-2290 1770-1870 2600-2680 |
| NJ-5D | 08/23/83 | Directional, Delineation | 2782 | | 1450-1810 2450-2600 2100-2280 |
| NJ-6D | 12/23/83 | · | 2600 | | 1350-1500 1650-2070 2380-2540 |
| NJ-7D | 11/30/83 | | 2837 | | 1440-1500 1690-2010 2350-2600 |
| NJ-8D | 12/23/83 | | 2922 | | 1870-2150 2450-2550 |
| SG-1 | 07/06/81 | Vertical, Exploratory | 2763 | | 2550-2650 1550-1650 |
| SG-2 | 10/11/81 | | 2945 | Main: Minor: | 2050-2150 1400-1500 2500-2700 |
| SG-3D | 01/08/83 | Directional, Exploratory | 2642 | Main: Ninor: | 1550-1850 1150-1375 |

| | | Temperature C Depth | | | | w MW Rating |
|--------|-----|------------------------|-------|------------|-----------|----------------|
| OK-1 | 197 | 700 | (unab | le to disc | harge) | |
| 0K-2 | 239 | 1150 | 0.7 | 1420 | 25 | 3.1 |
| 0K-3 | 224 | 954 | (unab | le to sust | ain disch | arge) |
| OK-4 | 299 | 1981 | (unab | le to disc | (harge) | |
| OK-5 | 310 | 1973 | 1.0 | 2000 | 32 | 7.3 |
| 0K-6 | 295 | 2450 | 1.1 | 1280 | 80 | 8.0 |
| 0K-7 | 321 | 2800 | 1.2 | 1410 | 86.5 | 10.5 |
| 0K-8 | 295 | 2450 | 0.62 | 1290 | 32 | 3.3 |
| OK-9D | 329 | 2890 | 0.72 | 1340 | 49.5 | 5.5 |
| OK-10D | 284 | 1611 | 0.69 | 1350 | 51.5 | 5.8 |
| OK-11D | 283 | 2800 | (unab | le to disc | harge) | |
| PN-13D | 324 | 2605 | 1.15 | 1360 | 32 | 5.8 |
| PN-14 | 312 | 2700 | 0.75 | 1373 | 29.9 | 3.5 |
| PN-15D | 283 | 1833 | 1,15 | 1150 | 78.5 | 6.1 |
| PN-16D | 321 | 3087 | 0.53 | 1414 | 40.6 | 5.0 |
| PN-17D | 293 | 2954 | 0.59 | 1070 | 54 | 3.4 |
| PN-18D | 309 | 2990 | 0.68 | 1242 | 43.3 | 4.0 |
| PN-19D | 306 | 3022 | 0.66 | 1328 | 47 | 5.1 |
| PN-20D | 330 | | 0.85 | 1346 | 49.3 | 5.5 |
| PN-21D | 298 | | 0.76 | 1037 | 38.8 | 2.2 |
| PN-22D | 324 | | 1.16 | | 48.7 | 5.0 |
| PN-23D | 323 | | 1.47 | | 63 | 6.7 |
| PN-24D | 318 | | | | 25.5 | 3.0 |
| PN-25D | 326 | | | le to sust | | |

4

| Well Name | Max. Deg. | Temperature C Depth | | | Mass Flow kg/s | MW Rating |
|--------------|--------------|------------------------|-------|------------|-------------------|--------------|
| | | | | | | |
| PN-25 | 298 | 2690 | 1.0 | 1330 | 95.0 | 10.3 |
| PN-27D | 312 | 2850 | 1.76 | 1353 | 71.9 | 8.1 |
| PN-28 | 289 | 2890 | 1.26 | 1350 | 59.1 | 6.6 |
| PN-29D | 324 | 2750 | 0.75 | 1250 | 65 | 6.2 |
| PN-30D | 320 | 2873 | 0.65 | 1239 | 53.6 | 5.0 |
| PN-31D | 319 | 2329 | 0.58 | 2067 | 93.7 | 22.1 |
| NJ-1D | 291 | 2797 | (unab | le to sust | ain discha | rge) |
| NJ-2D | 281 | 2888 | (unab | le to sust | ain discha | rge) |
| NJ-3D | 296 | 2671 | 1.02 | 1269 | 88 | 8.6 |
| NJ-4D | 301 | 2464 | 1.13 | 1140 | 53.7 | 4.1 |
| NJ-5D | 301 | 2776 | 0.68 | 1248 | 52.2 | 4.9 |
| NJ-6D | 311 | 2597 | 0.90 | 1238 | 68.1 | 6.8 |
| NJ-7D | 284 | 2827 | 0.95 | 1387 | 83.6 | 9.9 |
| NJ-8D | 284 | 2833 | 1.10 | 1182 | 39.5 | 3.3 |
| 56-1 | 277 | 2650 | 0.69 | 1150 | 53 | 4.1 |
| 56-2 | 283 | 1425 | 1.02 | 1275 | 85 | 8.4 |
| 5G-3D | 285 | 2152 | 1.05 | 1263 | 73.1 | 7.1 |

Notes:

- 1) All depths are in meters vertical referred to CHF
- MW rating is computed based on fullbore and 0.72 MPag separator pressure/vertical discharge